





Herkimer County Community College (foreground) and Villages of Herkimer, Ilion, and Mohawk and Mohawk River corridor (background)





Members of the Herkimer-Oneida Counties Governmental Policy and Liaison Committee, HOCTS' governing body:

MEMBERS

Bernard Peplinski, Sr. Chairman, Herkimer County Legislature (Chairman)

Anthony J. Picente, Jr. *Oneida County Executive (Vice Chairman)*

James W. Wallace Herkimer County Administrator

Vincent J. Bono Chairman, Planning & Development Committee, Herkimer County Legislature

Raymond Smith Chairman, Highways Committee, Herkimer County Legislature

Timothy J. Seymour Commissioner, Herkimer County Social Services

Gerald J. Fiorini Chairman, Oneida County Board of Legislators

George E. Joseph Majority Leader, Oneida County Board of Legislators

Philip M. Sacco Minority Leader, Oneida County Board of Legislators

Michael B. Waterman Chairman, Public Works Committee, Oneida County Board of Legislators

Robert M. Palmieri Mayor, City of Utica

Jacquelyn M. Izzo Mayor, City of Rome

Brian D. Lamica Mayor, Village of Ilion

Michael Mahoney Mayor, Village of Yorkville

John Bialek Mayor, Village of New York Mills

Scott M. Musacchio Supervisor, Town of Verona

Joseph Smith Supervisor, Town of Trenton

Glenn D. Asnoe Supervisor, Town of Frankfort

Brian M. Schultz Chairman, Central New York Regional Transportation Authority

Marie Therese Dominguez Commissioner, New York State Department of Transportation

Joanne M. Mahoney Chair, New York State Thruway Authority Board of Directors

SECRETARY

Regina Venettozzi Interim Commissioner, Department of Planning, Oneida County

TRANSPORTATION PROGRAM MANAGER

Dana R. Crisino, AICP Director, HOCTS (non-voting member)

HOCTS acknowledges and thanks the following participants for input during the development of Going Places:

- Members of the Technical Committee (see Section 1.5)
- Stakeholders and members of the public that interacted with HOCTS as part of the Going Places outreach efforts (See Section 9)
- · Consultant: Transpo Group, in association with Cambridge Systematics

Welcome to Going Places, the Herkimer-Oneida Counties Transportation Study's 2020-2040 Long-Range Transportation Plan. Please contact us if you would like to receive information in your preferred language.

Herkimer-Oneida Counties Transportation Study 321 Main Street Utica, NY 13501 315.798.5710 transplan@ocgov.net

Arabic

ريميكريه قعطاقم يف لقنلا قساردل يدملا قليوط لقنلا قطخ ، لاقتنالاا نكاماً يف مكب أَبحرم قلضفملا.قلضفملا كتغلب تامولعملا يقالت يف بغرت تنك اذإ انب لاصتالا يجري .ادينواً

Russian

Добро пожаловать в Going Places, План транспортных перевозок на дальние расстояния 2020-2040 гг., Разработанный Исследовательским округом Херкимер-Онеида. Пожалуйста, свяжитесь с нами, если вы хотите получать информацию на предпочитаемом вами языке.

Serbo/Croatian

Dobrodošli u Going Places, plan transporta velike udaljenosti Herkimer-Oneida županije 2020-2040. Kontaktirajte nas ako želite primati informacije na željenom jeziku.

Spanish

Bienvenido a Going Places, el plan de transporte de largo alcance 2020-2040 del estudio de transporte de los condados de Herkimer-Oneida. Póngase en contacto con nosotros si desea recibir información en su idioma preferido.

Vietnamese

Chào mừng bạn đến Đi Địa điểm, Nghiên cứu về Giao thông vận tải của các Hạt Herkimer-Oneida Từ 2020-2040. Vui lòng liên hệ với chúng tôi nếu bạn muốn nhận thông tin bằng ngôn ngữ ưa thích của bạn.



GOVERNMENTAL POLICY AND LIAISON COMMITTEE

Boehlert Center at Union Station 321 Main St., Utica NY 13501 Phone: 315.798.5710 E-mail: transplan@ocgov.net www.hocts.org

Chairperson, BERNARD PEPLINSKI, SR., Chairman, Herkimer County Legislature Secretary, REGINA VENETTOZZI, Interim Commissioner, Oneida County Dept. of Planning Vice-chairperson, ANTHONY J. PICENTE, JR. Oneida County Executive Director, DANA R. CRISINO, AICP, Herkimer-Oneida County Transportation Study

HOCTS Resolution 2019 - 27

HOCTS 2020 – 2040 Long Range Transportation Plan "Going Places"

- WHEREAS, the Herkimer Oneida Counties Transportation Study (HOCTS) is designated by the Governor of New York State as the Metropolitan Planning Organization (MPO) for the Utica-Rome Metropolitan Planning Area; and
- WHEREAS, Moving Ahead for Progress in the 21st Century (MAP-21) was signed into law on July 6, 2012, and Fixing America's Surface Transportation Act (FAST Act) was signed into law on December 4, 2015, both of which mandated elements that must be incorporated into an MPOs Long-Range Transportation Plan (LRTP); and
- WHEREAS, pursuant to MAP-21 and carried through into the FAST Act, MPOs must employ a transportation performance management approach in carrying out their federally-required planning and programming activities; and
- WHEREAS, Title 23, Section 134 of the United States Code requires that each MPO prepare and update an LRTP for planning that covers a 20-year forecast period; and
- whereas, Title 23, Section 134 of the United States Code requires that an LRTP shall, at a minimum, identify transportation facilities that should function as an integrated system, and include a fiscally-constrained financial plan for implementing the recommendations contained in the LRTP; and
- WHEREAS, HOCTS, in consultation with stakeholders and the public, has developed the 2020 2040 Long Range Transportation Plan "Going Places" in a manner that meets and/or exceeds the

requirements of Title 23, Section 134 of the United States Code; and

- WHEREAS, the LRTP has been exposed to a public input, review, comment period, and public hearing in accordance with Title 23, Section 134 of the United States Code and as prescribed in HOCTS Public Participation Plan 2016 Update and has been found to afford a public participation process that ensured equal opportunity for public involvement of all persons in the transportation planning process; and
- WHEREAS, the LRTP has been developed and reviewed by HOCTS staff, member agencies, and the HOCTS committee processes and its recommendations have been found to be consistent with the principles of sound transportation planning practices; and
- NOW, THEREFORE BE IT RESOLVED, that the Herkimer-Oneida Counties Transportation Study hereby adopts the 2020 – 2040 Long Range Transportation Plan "Going Places" as the official LRTP for the HOCTS MPO, in accordance with Title 23, Section 134 of the United States Code; and
- BE IT FINALLY RESOLVED, that the GP&L Committee hereby directs the Chairman to communicate this action to the appropriate State and Federal officials in the prescribed manner.

Bernard Peplinski, Sr.

Chairperson

Interim Secretary

contents

executive summary	
acronyms	ii
section 1 introduction	1
section 2 vision & guiding principles	7
section 3 goals & objectives	9
section 4 communities	13
section 5 transportation system	27
section 6 performance measures	
section 7 financing	51
section 8 project listing	
section 9 outreach	69
appendix a public outreach/comment do	
appendix b system performance report.	108

executive summary

The Herkimer-Oneida Counties
Transportation Study (HOCTS) is the
Metropolitan Planning Organization for
Herkimer and Oneida Counties, responsible
for a broad range of transportation
planning activities in the region.

Going Places is HOCTS' Long-Range Transportation Plan (LRTP). It lays out a fresh vision for the region's transportation assets and services for the next 20 years, with a horizon year of 2040. It updates HOCTS' previous (2014) LRTP. All of HOCTS' day-to-day activities are guided by the goals, objectives, priorities, and investment strategies outlined in its LRTP.

The main challenge for the HOCTS region will be to preserve the existing infrastructure to allow the transportation network to provide for tomorrow's mobility needs. Therefore, the vast majority of the region's transportation investment over the next 20 years will focus on state-of-good-repair maintenance and operations. However, constraints in the traditional sources of funding for transportation system investment mean that it is uncertain whether the required resources will be available. This is not limited to the HOCTS region - it is a recognized problem both statewide and nationally. While the solutions that will ultimately be enacted are unclear, Going Places discusses alternative funding options that are part of the national conversation about transportation infrastructure funding.

Aside from meeting basic maintenance needs, Going Places envisions taking action to ensure that HOCTS and its partners in the region are well-positioned to meet new challenges as they arise. The Plan aims to discuss the current and future transportation network, in accordance with the regional needs. It also includes a set of aspirational capital projects – projects that are identified as valuable, but not formally programmed for funding.

Finally, Going Places outlines a series of near-term in-depth studies to be undertaken, addressing emerging issues such as:

- The unique challenges raised by the on-road presence of Agricultural Vehicles in the HOCTS region;
- How the region can best leverage the national trend of rapid developments in Micromobility;
- Strategies to harden the region's infrastructure against the effects of extreme weather; and
- How to best prepare the region's infrastructure – including our communications networks – for the buildout of Connected and Autonomous Cars.

Going Places was prepared in the new Performance Based era of transportation planning in the U.S. The Plan describes HOCTS' commitments to supporting New York's statewide Performance Measures in areas such as safety, state-of-good-repair, and reliability. Progress towards Performance Targets will be monitored over time, and ultimately will help HOCTS in setting priorities in the future.

Long-Range Transportation Plans are periodically updated. Going Places will be revisited no later than 5 years after it is adopted by HOCTS. The HOCTS region has been buffeted by economic headwinds in recent decades, and has a number of active economic development efforts to attract and nurture growth industries such as Nanotechnology, Unmanned Aerial Systems, and Advanced Manufacturing. It is hoped that when this Plan is reviewed during HOCTS' next LRTP update, it will be recognized as having made a substantial contribution, by catalyzing transportation investments that support the region's efforts to achieve its potential.

acronyms

AASHT0	American Association of State Highway and Transportation Officials
AMP0	Association of Metropolitan Planning Organizations
CAV	Connected and Autonomous Vehicle
СВО	Congressional Budget Office
CFR	Code of Federal Regulations
CHIPS	Consolidated Local Street and Highway Improvement Program
CMAQ	Congestion Management Air Quality
CNYRTA	Central New York Regional Transportation Authority (Centro)
EV	Electric Vehicle
FAST Act	Fixing America's Surface Transportation Act of 2015
FFY	Federal Fiscal Year
FHWA	Federal Highway Administration
FRA	Federal Railroad Administration
FTA	Federal Transit Administration
GP&L	HOCTS' Governmental Policy and Liaison Committee
HOCTS	Herkimer-Oneida Counties Transportation Study
HSIP	Highway Safety Improvement Program
HTF	Highway Trust Fund
ITS	Intelligent Transportation Systems
LEP	Limited English Proficiency
LOTTR	Level of Travel Time Reliability
LRTP	Long-Range Transportation Plan
MEP	Modernization and Enhancement Program

MP0	Metropolitan Planning Organization
MVCC	Mohawk Valley Community College
NHFP	National Highway Freight Program
NHPP	National Highway Performance Program
NHS	National Highway System
NYS	New York State
NYSDOT	New York State Department of Transportation
ROI	Return on Investment
STBG	Surface Transportation Block Grants
ST0A	State Transit Operating Assistance
TAMP	Transportation Asset Management Plan
тсс	HOCTS' Transportation Coordination Committee
TERM	Transit Economic Requirements Model
TIP	Transportation Improvement Program
TNC	Transportation Network Company
TPC	HOCTS' Transportation Planning Committee
TTTR	Truck Travel Time Reliability
U.S. DOT	U.S. Department of Transportation
UAS	Unmanned Aerial System (i.e. drone)
ULB	Useful Life Benchmark
UPWP	Unified Planning Work Program
VMT	Vehicle Miles Traveled



section1 introduction

1.1 HOCTS' ROLE IN HERKIMER AND ONEIDA COUNTIES

Herkimer and Oneida Counties, located within New York State's Mohawk Valley, combine to form a region with a wide diversity of communities and landscapes, rich in historical significance dating to the pre-colonial era (see Figure 1.1).

The Herkimer-Oneida Counties Transportation Study (HOCTS) is the Metropolitan Planning Organization (MPO) responsible for planning the twocounty region's transportation system.

Like all of the country's approximately 400 MPOs, HOCTS engages in planning processes guided by the "Three Cs" (Continuing, Cooperative, and Comprehensive), as enshrined in the enabling federal law.

MPOs vary greatly in size, geography, population, growth trends, the economic and social activities within their regions, and the nature of their transportation systems. New York State is home to 14 MPOs, which are the venues for managing the major challenges and

opportunities facing the transportation system in each of their regions.

HOCTS serves the Herkimer and Oneida Counties region through a broad set of ongoing transportation planning activities. HOCTS is charged with planning the region's transportation system, with specific focus on disbursing federal funding. Operations of the transportation network, however, are performed by HOCTS' partner entities in both the public and private sectors. For instance, Centro operates some of the region's public bus services, and the New York State Thruway Authority operates Interstate 90, the region's major east-west roadway corridor.

MPO planning activities are, by design, open processes. HOCTS meets and goes beyond baseline federal requirements by interacting with stakeholders in various ways, both formal and informal, as well as routinely engaging with the wider public in Herkimer and Oneida Counties.

MPO requirements vary depending on several factors. One is having an urbanized area over 200,000 population, and another is being in non-attainment with federal air quality standards. Neither of these apply to the HOCTS region.

"[It is] national policy that the MPO designated for each urbanized area is to carry out a continuing, cooperative, and comprehensive performance-based multimodal transportation planning process"

U.S. Code (23 CFR § 450.300)

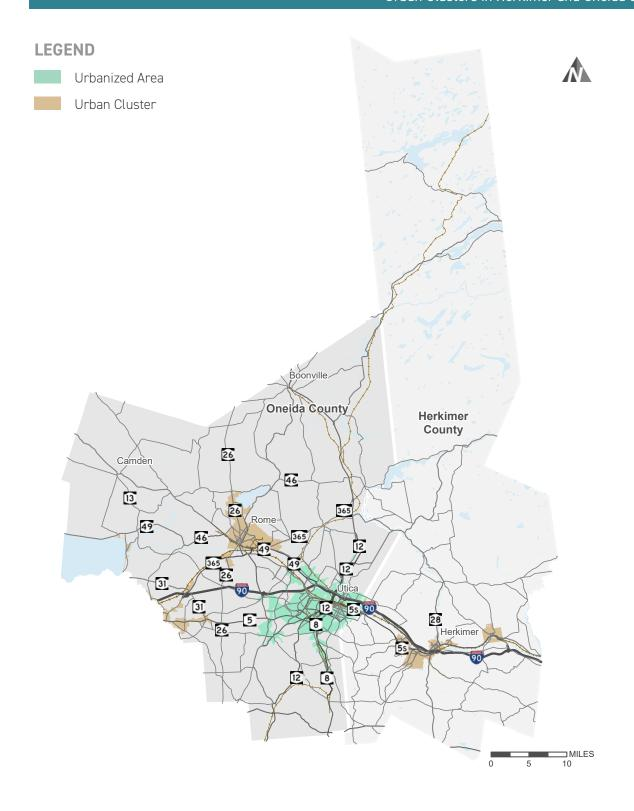




FIGURE 1.2: View of Oriskany Street at Genesee Street improvements in downtown Utica.

GET IN TOUCH

HOCTS staff is available to discuss any suggestions or concerns about the region's transportation system, at any time, whether as part of a specific planning study or more generally.

The HOCTS office is located in historic Union Station in downtown Utica.

Staff is able to receive input from any interested stakeholder or member of the public, in English or whichever language you are most comfortable communicating in.

HOCTS' formal Public Participation Plan can be accessed at:

https://www.ocgov.net/oneida/sites/default/files/hoctsmpo/PublicNotices/HOCTS%20PPP%20update%202016%20v1.4.2%20FINAL.pdf









1.2 WHAT IS A LONG-RANGE TRANSPORTATION PLAN?

MPOs produce three major Work Products with different time horizons, each of which is mandated by federal legislation.

This document, *Going Places*, is HOCTS 2020-2040 Long-Range Transportation Plan (LRTP). The primary MPO Work Products are as follows:

- The Unified Planning Work Program (UPWP)¹
 A short-horizon document that identifies specific activities that will be performed in the next program year, and serves as a near-term budget.
- The Transportation Improvement Program (TIP)²
 A mid-range (3-5 year) document that lists priority
 projects to enhance the region's transportation system
- The Long-Range Transportation Plan (LRTP) A document with a horizon of at least 20 years into the future.

All three of these documents must be fiscally constrained, meaning that planned investments are in balance with reasonably expected financial resources.

HOCTS has maintained a long-range transportation vision since its founding in the 1963, with Going Places the newest edition. Prior to national MPO planning processes being instituted in the 1962, earlier transportation planning

¹ https://ocgov.net//sites/default/files/hoctsmpo/UPWP/2019-20/HOCTS%20UPWP%202019-20%20W%20RES.pdf

² https://ocgov.net//sites/default/files/hoctsmpo/TIP/2020-25/ TIP%202020-25%20FINAL%20DRAFT%20050619.pdf



FIGURE 1.3: Mid-20th century conceptual designs for the North-South Arterial
Reproduced from the Utica Urban Area Report (1950)

efforts in the region include planning studies for the NYS Thruway and the 1950 Urban Area Report for Utica, which proposed the region's North-South Arterial Highway (NYS Routes 8/12); see Figure 1.3.

1.3 FEDERAL TRANSPORTATION PLANNING REQUIREMENTS

Over the past six decades, there have been regular revisions to the basic "Three C" (Comprehensive, Cooperative, and Continuing) framework through which MPOs plan their region's transportation system.

The most recent update comes from the 2015 federal legislation known as the FAST Act (see next page). Prior to this, the previous major piece of federal transportation was 2012's MAP-21 law (Moving Ahead for Progress in the 21st Century). MAP-21 introduced the new requirement for MPOs to do Performance-Based Planning in support of decision-making about the transportation system. This involves setting Performance Measures, as well as Performance Targets, and engaging in actions to achieve the targets.

The FAST Act has brought heightened focus on performance-based, outcomes-focused planning. Planning for freight movements is further emphasized. MPOs are also now required to consider resiliency, reliability, and stormwater impacts in their LRTPs, as well as enhancing travel/tourism. These new planning factors are addressed in later sections of this document.

THE IMPORTANCE OF A LONG-RANGE TRANSPORTATION PLAN

The Long-Range Transportation Plan (LRTP) has the longest time horizon of any of HOCTS' Work Products. Going Places looks 20 years into the future for Utica and its surrounding region, and MPOs of larger and more complex metropolitan areas must plan even further into the future.

Federal law requires HOCTS' LRTP to be updated no less frequently than every five years.

During the next five years, HOCTS' other planning efforts all must be consistent with the LRTP's vision. Going Places is HOCTS' primary opportunity for fresh thinking about the future of transportation in Herkimer and Oneida Counties.

FAST ACT | VITAL STATISTICS

FULL NAME

Fixing America's Surface Transportation Act



December 4, 2015

BIPARTISAN SUPPORT

Passed 83-16 in the U.S. Senate, 359-65 in the House of Representatives



Authorizes \$305 billion in federal funding, for the period 2016 to 2020



SCOPE

Areas addressed by the FAST Act include highways, highway and motor vehicle safety, public transportation, motor carrier safety, hazardous materials safety, rail, and research, technology, and statistics programs

1.4 TRANSPORTATION PLANNING IN NEW YORK STATE

Transportation Planning in the HOCTS region is guided by and consistent with New York's priorities for the transportation network. HOCTS staff routinely work together with counterparts at the State level to ensure coordination between the regional and state levels of transportation planning. Of paramount importance are the "Forward Four" guiding principles established by the State:

- Preservation First The primary focus is on Safety and Preservation
- System not Projects Make most effective use of the current system, considering transportation projects in the context of the wider system

- Maximize Return on Investment (ROI) Invest resources to produce greatest benefits in the current resource-constrained environment
- Make it Sustainable Incorporate sustainability considerations into decisions and actions.

NYS prepares a Statewide Transportation Improvement Program³, a process which involves consultation with HOCTS and the other MPOs in New York State. The State's Transportation Master Plan⁴, published in 2006, is due to undergo a multi-year updating process beginning in 2020. This will follow on from the State's publication in August 2019 of the first Statewide Freight Plan.⁵ Other relevant efforts at the State level include New York's Energy Plan,⁶ Rail Plan,⁷ Transportation Asset Management Plan, Mohawk Valley Regional ITS Architecture.9 Regional Economic Development Councils, planning efforts, and Climate Change policymaking¹¹.

³ https://www.dot.ny.gov/programs/stip

⁴ https://www.dot.ny.gov/portal/page/portal/main/transportation-plan/repository/masterplan-111406.pdf

⁵ https://www.dot.ny.gov/portal/page/portal/content/delivery/Main-Projects/projects/P11618881-Home/P11618881-repository/NYS%20Freight%20Plan%20September_2019.pdf

⁶ https://energyplan.ny.gov/

 $[\]begin{tabular}{ll} \hline \textbf{7} & \underline{\textbf{https://www.dot.ny.gov/divisions/policy-and-strategy/planning-bureau/state-rail-plan/repository/State%20Rail%20Plan%202009-02-10.pdf} \\ \hline \end{tabular}$

⁸ https://www.dot.ny.gov/programs/capital-plan/repository/Final%20TAMP%20June%2028%202019.pdf

⁹ http://www.consystec.com/newyork/mohawkv/web/files/projectdocs/NYSD0T%20R2%20Architecture%20Document-%20Final.pdf

¹⁰ https://esd.ny.gov/regions/mohawk-valley and https://regionalcouncils.ny.gov/mohawk-valley

¹¹ https://www.governor.ny.gov/news/statement-governor-andrew-m-cuomo-passage-climate-leadership-and-community-protection-act

1.5 HOCTS' PLANNING PARTNERS

The urban transportation planning framework created in the 1960s placed the cooperative nature of the process at the core of the system.

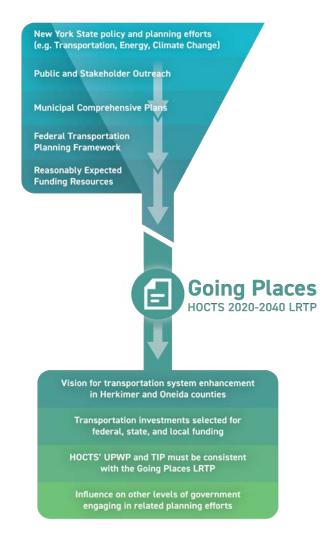
In this spirit, *Going Places* has been prepared as a partnership between HOCTS and our partners in planning the region's transportation system, with a three-tier approach.

The first tier of partners is the membership of the Technical Committee for overseeing the preparation of Going Places:

- Birnie Bus Service, Inc. (third-party contracted operator of Oneida County Rural Transit and various human services transportation)
- Central New York Regional Transportation Authority (Centro)
- · City of Rome
- City of Utica
- Federal Highway Administration
- · Herkimer County Highway Department
- New York State Department of Transportation
- · New York State Thruway Authority
- Oneida County Department of Planning
- Oneida County Department of Public Works
- Parkway Center (Oneida County's third-party contractor for mobility management)

Members of the Technical Committee met regularly throughout the second half of 2019 to oversee the development of this Plan.

The second and third tiers of HOCTS' partners are stakeholders (which are external organizations, whether public or private), and the wider public in Herkimer and Oneida Counties. Section 9 describes the Outreach activities to engage stakeholders and the public as part of the development of the Going Places long-range transportation plan.



"Insufficient investments have resulted in declining system conditions and a growing backlog of needs in order to bring our system to a state of good repair. Simply stated, we have more needs than money-both our federal and state resources are constrained."

New York State Department of Transportation

(https://www.dot.ny.gov/divisions/operating/opdm/local-programs-bureau/srts/repository/guiding%20principles.pdf)

section2 vision & guiding principles



To develop an integrated, intermodal transportation system which efficiently, conveniently, and reliably provides a mobility network that is responsive to the community's needs for the safe and secure movement of people and goods.

2.1 THE HOCTS VISION

As the entity responsible for comprehensive transportation planning in Herkimer and Oneida Counties, HOCTS seeks to invest strategically in the transportation system to advance the region's Goals and Objectives.

2.2 HOCTS' GUIDING PRINCIPLES

The following principles guide and underscore HOCTS' planning activities.

HOCTS' GUIDING PRINCIPLES

- Transportation plans and programs will seek to maintain the established and varied setting that makes the area an attractive place to live, work and visit, while bringing positive changes to the natural and built environments that outweigh the associated costs.
- Improving the scope and coordination of the transit system will enhance mobility options for those that cannot or will not rely solely on the automobile; in turn it will help reduce the physical, environmental, and capital costs associated with the transportation network.

- Maintaining and operating an integrated transportation system that considers *safety* for all users and all modes.
- Emphasis will be placed on designing capital projects that routinely consider accommodations for non-motorized modes of transportation.
- Coordination of land use planning, economic development, and transportation planning activities is essential to maximize the region's potential.
- Regional issues require cooperation of municipalities and organizations that transcend established jurisdictional boundaries.
- Encouraging infill development and redevelopment through the prioritization of system investments is preferable to facilitating large-scale development outside of established residential and commercial areas that result in expansions.
- A continued commitment to public participation will be upheld to ensure HOCTS is planning with the region's resident's, recognizing them as the customers of the system and the group most directly affected by its operations.

section3goals&objectives

TOP PRIORITIES AMONG HOCTS' GOALS AND OBJECTIVES

The Going Places Technical
Committee engaged in a Priority
Evaluator exercise. While
HOCTS seeks to progress each
of its Goals and Objectives
listed in this section, the Priority
Evaluator exercise was intended
to help identify the relative
prioritization among them.

Via this exercise, the Committee identified the following goals as the top two priorities for the HOCTS region:

- 1. System Preservation
- 2. Mobility and Accessibility

The Priority Evaluator found the following Objective to be the top priority among Committee members:

Mobility/access to places of work and locations where goods and services may be obtained.

3.1 FEDERAL PLANNING FACTORS AND OUR GOALS/OBJECTIVES

HOCTS established Goals and Objectives for itself in coordination with its planning partners in the two-county region. This process is guided by the federal planning factors updated by the FAST Act, the nation's most recent major legislation affecting urban transportation planning processes.

Table 3.1 shows the relationship between the national Planning Factors and the individual sections of *Going Places*.

HOCTS' Goals and Objectives from the previous LRTP were reviewed as part of the development of the Going Places LRTP and updated to reflect the new national Planning Factors as well as the region's priorities.

HOCTS' Objectives are each oriented around one of the Goals. These are presented on pages 11 and 12.

FEDERALLY MANDATED PLANNING FACTORS



Support the **ECONOMIC VITALITY** of the metropolitan area, especially by enabling global competitiveness, productivity, and efficiency.



Enhance the **INTEGRATION** and **CONNECTIVITY** of the transportation system, across and between modes, for people and freight.



Increase the **SAFETY** of the transportation system for motorized and non-motorized users.



Promote **EFFICIENT** system management and operation.



Increase the **SECURITY** of the transportation system for motorized and non-motorized users.



Emphasize the **PRESERVATION** of the existing transportation system.



Increase **ACCESSIBILITY** and **MOBILITY** of people and freight.



Enhance TRAVEL and TOURISM.



Protect and enhance the **ENVIRONMENT**, promote **ENERGY CONSERVATION**, improve the **QUALITY OF LIFE**, and promote **CONSISTENCY** between transportation improvements and State and local planned growth and economic development patterns.



Improve the **RESILIENCY** and **RELIABILITY** of the transportation system and reduce or mitigate stormwater impacts of surface transportation.

TABLE 3.1: Retationship between HOC1S 2020-2040 LRTP and FAST Act Planning Factors									
	SECTION OF GOING PLACES								
PLANNING FACTORS	Introduction	Vision & Guiding Principles	Goals & Objectives	Communities	Transportation System	Performance Measures	Financing	Project Listing	Outreach
Economic Vitality		Χ	Χ	Χ	Χ	Χ		Χ	
Safety		Χ	Χ	Χ	Χ	Χ	Χ	Χ	
Security		Х	Χ	Χ	Χ	Χ	Χ	Χ	
Accessibility & Mobility		Χ	Χ	Χ	Χ			Χ	
Environment, Energy Conservation Quality of Life		Х	Χ	Х	Х			Χ	
Integration & Connectivity		Χ	Χ	Χ	Χ			Χ	
Management & Operation		Χ	Χ		Χ	Χ	Χ	Χ	
Preservation		Χ	Χ	Χ	Χ	Χ	Χ		
Resiliency & Reliability		Χ	Χ	Χ	Χ	Χ			
Travel & Tourism		Χ	X	X	X				









MOBILITY AND ACCESSIBILITY

GOAL

Use a strategic approach to provide mobility and accessibility opportunities.

OBJECTIVES

- Implement Intelligent Transportation Systems (ITS) strategies and other remedies to alleviate congestion.
- Ensure sufficient mobility and adequate access to places of work and to locations where goods and services may be obtained.
- Expand inter-city and rural public transportation as appropriate and economically feasible.
- Reduce conflicts among transportation modes and services through coordination of operations and improvements.
- Implement cost-effective improvements that reduce the frequency and severity of crashes.
- Support multimodal accessibility to the region's tourist facilities, for all travelers including the mobility disadvantaged.

ECONOMIC EFFICIENCY

GOAL

Judiciously allocate resources to maximize the efficiency of transportation improvements.

OBJECTIVES

- Reduce congestion.
- Maximize the benefits from investment in transportation improvements.
- Minimize the cost of transportation improvements.
- Emphasize energy conservation in transportation improvements.
- Encourage investment in intelligent transportation systems (ITS) technologies to improve the reliability of the transportation network.

LAND USE

GOAL

Develop a transportation system which is supported by and supports regional land use planning and local land use plans.

OBJECTIVES

- Provide transportation improvements consistent with regional and local land use plans.
- Extend public transportation services to new areas.
- Minimize transportation improvements that require significant impact on agricultural lands.
- Improve access to commercial areas, industrial sites, and regional employment centers.

goals





SYSTEM PRESERVATION

GOAL

Invest in preserving the transportation system to make the most sustainable use of existing assets, services and resources.

OBJECTIVES

- Operate and maintain the transportation network to enhance comfort, convenience, safety and security.
- Use existing parking facilities efficiently.
- Enhance existing facilities to provide for better bicycle and pedestrian circulation within the transportation network.
- Protect the capital investment in existing infrastructure and contribute to safety and stable traffic flow through state-ofgood-repair maintenance.
- Encourage the continuation of operating assistance for public transportation to ensure adequate levels of service.

ENVIRONMENTAL IMPACTS

GOAL

Avoid and/or mitigate negative environmental impacts while protecting the region's transportation infrastructure from environmental threats.

OBJECTIVES

- Encourage transportation improvements that are located within existing rights-of-way.
- Minimize impacts of transportation improvements on residential neighborhoods.
- Reduce the impacts of transportation improvements within industrial and commercial areas.
- Mitigate impacts on environmentally sensitive areas, as well as natural, historic, and archaeological sites.
- Manage impacts on stormwater flow patterns.
- Enhance the resiliency of the region's transportation system by preparing infrastructure for the impacts of increasingly extreme weather events.

section4 communities

4.1 REGIONAL SETTING

The Utica urbanized area and surrounding Herkimer and Oneida Counties (the HOCTS region) is situated between Syracuse (approximately 50 mi. to the west) and Albany (roughly 80 mi. to the east).

The two counties are each roughly the same physical size (Oneida is 1,412 sq. mi. and Herkimer is 1,213), however Oneida County has approximately three times the population of Herkimer County. Herkimer County is predominantly rural, with vast tracts of wilderness and other protected conservation areas.

The region's population centers are oriented primarily along the east-west Mohawk River Valley corridor. For HOCTS' transportation planning purposes, the Utica urbanized area (see Figure 1.1) is centered on the City of Utica and stretches from Rome in the west to Little Falls in

"We are working to modernize our manufacturing base, the core of our regional identity. We are unleashing the power of innovation by focusing investments in STEM industries to engineer the technology of the future. We are working with our local municipalities to create new downtowns, main streets, and to build sustainable neighborhoods. We are bringing locally produced farm products to your table, and tables across the country. Along with our partners in workforce development, we are working to unlock the potential of our entire population to make sure nobody is left behind."

--MV EDGE (Mohawk Valley Economic Development Growth Enterprises Corporation) 2018 Annual Report

the east. The entirety of the two counties, encompassing both urban and rural areas, is the HOCTS metropolitan planning area.

The HOCTS region contains five urban clusters, which have smaller population levels than urban areas:

- Ilion-Herkimer:
- Little Falls;
- Oneida;
- Rome: and
- Sylvan Beach.

Population in the two-county region reached a peak of 341,000 in the 1970 Census, and stood at 299,000 at the 2010 Census (see Table 4.1 showing the time trend, and Figure 4.1 showing population density in the region). This decline can be attributed to deindustrialization and the loss of manufacturing jobs that adversely affected many of the nation's legacy industrial

employment centers, particularly in the Northeast and Midwest.

Population has been essentially stable between 2000 and 2010, after the sustained declines experienced in the late 20th Century, The U.S. Census Bureau's most recent population estimates for the two counties combined is a decrease of 3% between 2010 and 2018, with faster population decline in Herkimer County (-4%) than Oneida County (-2%). This trend is based on estimates, and the full population count in the 2020 Census will be needed in order to determine whether

TABLE 4.1: Population change in the HOCTS region, from 1950

YEAR	POPULATION (Thousands)	CHANGE FROM PREVIOUS CENSUS
2018	291	-3%
2010	299	0%
2000	300	-5%
1990	317	-1%
1980	320	-6%
1970	341	+3%
1960	331	+16%
1950	284	N/A

population has decreased as is currently estimated to do by the Census Bureau.

As of 2018, the estimated median age – where half of the population is older and half is younger – in Oneida County is 41 years and in Herkimer County is 44 years. This compares to 39 years for New York State as a whole. Median age in the HOCTS region has been steadily increasingly, as it has in both New York State and nationally. 18% of residents are age 65+.

Within the HOCTS region, 16% of residents live in poverty. This increases to 26% among children under 18 years of age. 18% of residents receive food stamps or SNAP benefits. Poverty is concentrated in denser urban areas, however is also found in rural portions of the counties. 15% of the HOCTS region population identifies as having a disability, including 34% of elderly residents, as defined by the American Communities Survey.

While the percent of the population identifying itself as being African-American has increased slightly (from 4.6% in 2012 to 5.2% in 2017), the Asian population has increased by a third, with more than 9,500 residents indicating they are of Asian descent. The number of residents identifying as Hispanic has grown from 12,000 in the 2010 Census to nearly 14,000 in 2017.

Overall, the Census Bureau estimates there are approximately 44,000 people in the region who qualify as being of "minority" racial status (that is to say they identify themselves as something other than "white non-Hispanic").

The two-county region has a Limited English Proficiency (LEP) population of approximately 10,000 residents.

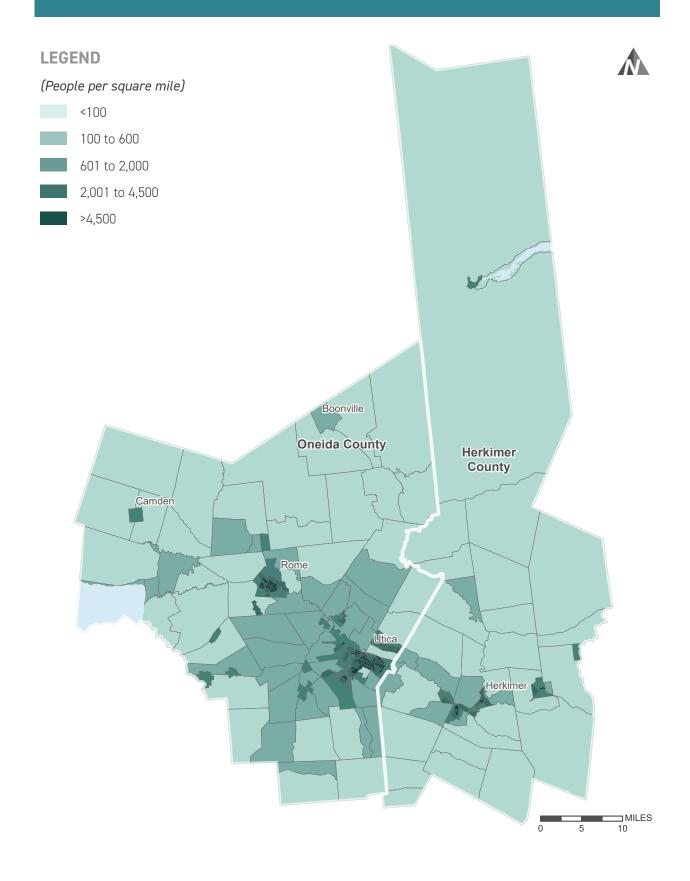
Utica is a U.N. designated refugee resettlement city.

Immigrants/refugees to the region tend to settle primarily within the City of Utica and are often initially heavily dependent on social services. The cultural differences and language barriers of these immigrant/refugee populations create significant barriers for securing employment, accessing public transportation, and obtaining personal transportation.

The municipalities within the HOCTS region with the greatest number of housing starts between 2000 and 2017 were New Hartford (990) and Utica

HOCTS partners with the US Census Data Affiliate housed in the Oneida County Department of Planning to monitor trends and analyze demographic data for the two-county planning area.

FIGURE 4.1: Distribution of population density in the HOCTS region, by Census Tract





HOW RESIDENTS OF HERKIMER AND ONEIDA COUNTIES TRAVEL

More than four out of five workers residing in the HOCTS region drive to work alone. This fraction has increased slowly in recent decades.

Carpooling has decreased steadily over time, with working at home becoming

more common. The majority of workers report a commute of under 20 minutes duration.

11% of households in the region do not own an automobile, which is a structural constraint on this population's mobility options.

(632), both in southeastern Oneida County, followed by the town of Webb (550) in northern Herkimer County. The most recent update of municipal Comprehensive Plans in the region varies greatly, with Marcy having completed an update in year 2016, others dating from decades ago, and still other communities having no formal Comprehensive Plan.

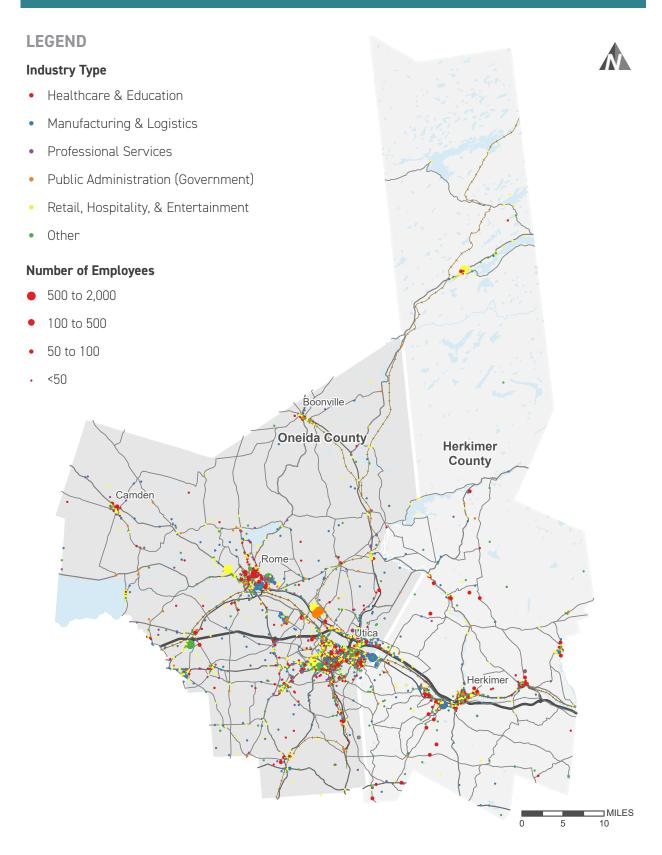
4.2 ECONOMY

The HOCTS region has experienced economic challenges beginning in the late 20th Century. The U.S. Bureau of Economic Analysis estimates average personal income at \$40,000 in Herkimer County and \$43,000 in Oneida County (as of 2017). Both are roughly 20% lower than the statewide level of \$62,800, which is higher in part due to more affluent downstate counties. For comparison, average income in other selected locations upstate is \$41,000 in neighboring Montgomery County (which includes Amsterdam), \$49,000 in Schenectady County, \$49,000 in Erie County (which includes Buffalo), and \$50,000 in Onondaga County (which includes Syracuse).

HOCTS actively engages with the region's Limited English Proficiency population. The survey performed for this project was translated into the five languages spoken most frequently in LEP households: Arabic, Russian, Serbo/Croatian, Spanish, and Vietnamese. Speakers of other languages were also provided, in writing in every language supported by Google Translate, the opportunity to request the survey in their preferred language.

The City of Utica, where refugees are estimated to account for 11% of the population, has been dubbed "the town that loves refugees."

More than 16,000 people have come to the region through the Mohawk Valley Resource Center for Refugees, including 3,000 since 2010.



TΔRI F 4.2.	Employment	hv	industry	ı in	the	HOCTS	region
IADLL 4.2.	LITIDIOVITICIT	ν	แแนนอน ข	' '	UIIC	110013	1 Cuion

INDUSTRY	2018 EMPLOYMENT	% CHANGE FROM 2010
Education and Health Services	26,773	+8%
Trade, Transportation, and Utilities	20,377	-4%
Manufacturing	11,257	+1%
Leisure and Hospitality	10,734	+7%
Professional and Business Services	7,832	-6%
Financial Activities	6,508	-7%
Other Services	3,447	+4%
Construction	3,143	+4%
Information	1,552	-31%
Natural Resources and Mining	551	+11%
Unclassified	92	-1%
All Private Sector	92,266	+1%
Local Government	20,307	-6%
State Government	7,321	-7%
Federal Government	2,392	-26%
Total	122,285	-1%

The table above shows trends in employment between 2010 and 2018, per the U.S. Department of Labor. Overall employment declined very marginally in the 2010s, however private sector employment grew slightly.

The largest sector (by employment) is Education/Health Services, followed by Trade/Transportation/Utilities, Local Government, Manufacturing, and Leisure/Hospitality (see Table 4.2). The region's largest single employer is the Turning Stone Resort Casino located in the western potion of Oneida County, in the town of Verona. Opened in 1993, the Turning Stone Casino is an enterprise of the Oneida Indian Nation.

Particularly important sectors of HOCTS region's economy include the Agriculture, Education, Healthcare, Manufacturing, and Tourism.

A major event affecting the region's economy was the 1995 closure of Griffiss Air Force base located in Rome. At full operation, Griffiss AFB accounted for one-third of Rome's economy.

Griffiss AFB, through the Base Realignment and Closure (BRAC) program, has been transitioned to the 3,600 acre Griffiss Business and Technology Park, which includes the Griffiss International Airport. The Technology Park hosts a workforce of 5,800 and a total of 77 employers. There are plans for a Commercial Passenger Terminal Building on the airport and new housing is in progress within the Technology Park to meet the growing market demands. As noted in Section 5.6, a unique asset is the designation of the former base as one of six testing sites nationally for unmanned aerial systems (i.e. drones).

MANUFACTURING

Manufacturing is a key part of the region's economic base, and the focus of much of its economic development efforts.

In addition to longstanding manufacturing firms located in the HOCTS region, such as the 1,200-employee Remington Arms plant in Ilion, the two counties are oriented towards attracting employers in sectors that are emerging as new growth opportunities in

"A diversity of creative entrepreneurs built on a model of partnerships with our educational institutions, employers, community agencies, and students will drive the City's economy, increase job opportunities, and contribute to a greater quality of life for all."

-- City of Utica 2011 Master Plan

the 21st Century, such as nanotechnology and advanced manufacturing.

A noteworthy recent success is the announcement in Fall 2019 that Cree, Inc. would invest \$1 billion to build the world's largest silicon carbide fabrication facility in Marcy, leading to the creation of 600 jobs.

AGRICULTURE

The HOCTS region's agricultural sector encompasses some 1,572 operating farms as of 2017, per the U.S. Department of Agriculture. Agriculture in the region is also linked with other economic sectors such as tourism. The F.X. Matt Brewing Company's brewery in Utica, for instance, is an "agritourism" draw.

The U.S. Department of Agriculture's 2017 Census of Agriculture reports that there are 117,000 and 193,000 acres of farmland in Herkimer and Oneida Counties, respectively, with annual production worth \$158 million.

The trend over time has been consolidation into a smaller number of larger farms. Farmland preservation is an issue of concern in the region. Oneida County's 2017 Agricultural and Farmland Protection Plan¹ identifies the Town of Marcy as having the agricultural resources under the greatest threat, due to development pressures related to nanotechnology development in Marcy. Both Herkimer and Oneida



Counties are in the process of updating their Agriculture and Farmland Protection Plans.

As noted in Section 5, the highways in the HOCTS region are trafficked by a relatively large number of agricultural vehicles. These present unique safety and operational risks, as well as the possibility of premature wear and tear to the road surface. HOCTS therefore proposes (see Section 8) to undertake a detailed study of issues raised by the presence of agricultural vehicles and operations on the roadway network.

EDUCATION

Education plays a unique role in the region's economy, as both a major employment sector and a provider of training opportunities for workforce development.

Major educational institutions in Herkimer and Oneida Counties include:

- Hamilton College
- Herkimer College
- Houghton College
- Mohawk Valley Community College (MVCC)
- Pratt MWP
- SUNY Polytechnic Institute
- Utica College

MVCC hosts thINCubator (logo pictured below left), an 8,500 square foot facility that supports the development and growth of small business in the region through dedicated co-working space and a range of educational initiatives tailored to entrepreneurs.

The region's education sector coordinates closely with the private sector and economic development agencies in the region on workforce development. For instance, the 2019 announcement of Cree, Inc's advanced manufacturing facility in Marcy was accompanied with a statement of intent to develop training programs and internships with the region's community colleges and four-year institutions.

 $^{1\} https://www.ocgov.net/oneida/sites/default/files/exec/FarmlandProtection/Oneida\%20County\%20Farmland\%20Protection\%20Plan.pdf$

ONEIDA COUNTY VISION 2020

Oneida County launched the Vision 2020 initiative in 2013, with a mission to address the needs of preparing the County for a new economy.

Vision 2020 includes a focus on transportation in the County, among other county-wide issues including workforce development, housing, and supporting under-served populations.

Vision 2020's Transportation Committee was initiated in 2015, and has three distinct focus areas: Accessibility, Connectivity, and Alternatives to the Automobile.

Vision 2020 has a goal of supporting the development of this Long-Range Transportation Plan. Among other specific accomplishments, Vision 2020 has formalized the need for a study addressing NYS Thruway Exit 31 and regional connectivity, which is reflected in the Going Places Project Listing (Section 8). The Transportation Committee is also considering the possibility of a county-wide "Complete Streets Policy," as well as opportunities to improve subregional connectivity of the transportation network.

HEALTH CARE

Along with Education, Health Care was the fastest growing economic sector in the HOCTS region in the 2010s. Health care is likely to continue playing a leading role, given expected continued aging of the region's population.

The health sector is particularly relevant to HOCTS' mission because of the mobility challenges to access essential health care services.

It is also important economically as an entry point to the labor market for the welfare-to-work pathway, however transportation has been identified in the region as a major barrier to accessing this category of employment.

A wide range of health-related agencies and external organizations serve on HOCTS' Transportation Coordination Committee, which provides input into "There is an overwhelming need for reasonably priced and reliable medical transportation services...Hospitals in the area tend to resort to taxi service very often due to a lack of good medical transportation service."

-- HOCTS 2017-2020 Coordinated Public Transit-Human Services Transportation Plan

the region's Coordinated Public Transit-Human Services Transportation Plan and related ongoing efforts. The current plan was adopted in 2016 and is due for updating by the end of 2020.

Major sites in the region's health care industry include the St. Luke's and St. Elizabeth's campuses of the Mohawk Valley Health System, Rome Memorial Hospital, Little Falls Hospital, as well as skilled nursing facilities, nursing homes, and physician's offices located throughout the two counties.



FIGURE 4.3: Ft. Stanwix National Monument (SOURCE: Wikimedia Commons)

TOURISM

HOCTS closely coordinates with Oneida County Tourism, which supports visitors through travel guides as well as other activities. A wide variety of tourist attractions are found throughout the two counties, many of which have distinctive seasonal profiles:

- Adirondack Park
- Boilermaker Road Race
- Erie Canal Heritage Corridor, including Lock 17
- F.X. Matt Saranac Brewery
- Fort Stanwix National Monument
- Gems along the Mohawk
- General Herkimer Homestead
- Herkimer Diamond Mines
- · Munson Williams Proctor Arts Institute
- Oriskany Battlefield
- Turning Stone Resort Casino
- Utica 700
- Water Safari

The Ft. Stanwix National Monument in Rome is a National Park overseen by the U.S. National Park Service. It is a strategic site of historical significance from the pre-European settlement and Colonial eras. The U.S. Department of Transportation's Volpe Center is currently in the early stages of a study of access to Ft. Stanwix. HOCTS is actively participating in this study, which is updating the most recent similar study published in 2010.

4.3 OUTLOOK

The following Forecasting snapshot (next page) describes the demographic and employment forecasting processes. Regionally, a small population decline (-3%) is forecast over the next 20 years, with employment essentially flat.

We close this section by noting that the demographic and employment forecasts are not foregone conclusions. The region is the subject of multiple active economic development efforts sponsored by various levels of government. The success of the region at attracting growing 21st Century industries will play the most important role in determining the region's future patterns of demographic and employment growth. The role of HOCTS is to ensure that transportation infrastructure and services in the two counties support the region in growing and developing to its full potential.



DEMOGRAPHIC AND EMPLOYMENT FORECASTING

Planning for future transportation needs requires insight into how the future patterns of population and economic growth will build on past trends in the region. Therefore, population and employment forecasts for individual portions of the HOCTS region were prepared as part of the development of Going Places.

The approach to forecasting population for the two-county region draws on Census data from years 2000 and 2010 as well as County-level population projections for year 2040 which are prepared for each of New York State's counties by Cornell University's Program on Applied Demographics (PAD).

PAD's year 2040 population forecasts for Herkimer and Oneida Counties were used as control totals for each county, and growth/decrease patterns for each Census block group during the 2000-2010 period were projected forward, subject to maintain the overall control totals. Figure 4.1 shows the 2010 distribution of population, and Figure 4.4 shows the changes forecast by the year 2040.

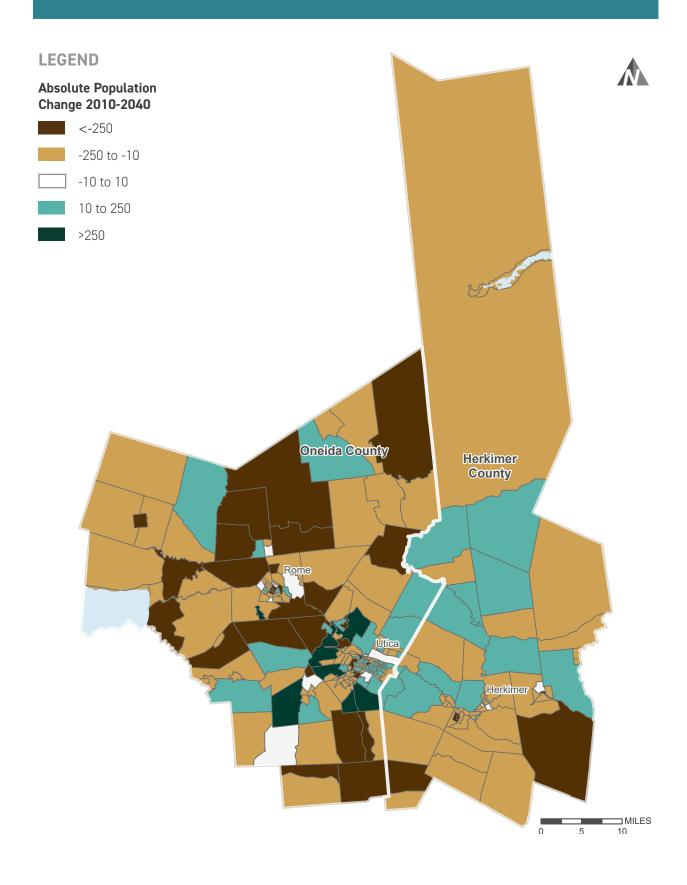
Cornell PAD forecasts population to decrease in both of HOCTS' counties to the year 2040, with an overall decrease of 4% from 2019-2040. There is considerable uncertainty about population projections for the region, which will depend heavily on future trends in each of the contributors to population change: Births, Deaths, In-migration, and Outmigration. There are a range of divergent views among demographers in the region about the likelihood that the Cornell PAD projections of smoothly decreasing future population out to the year 2040 will occur.

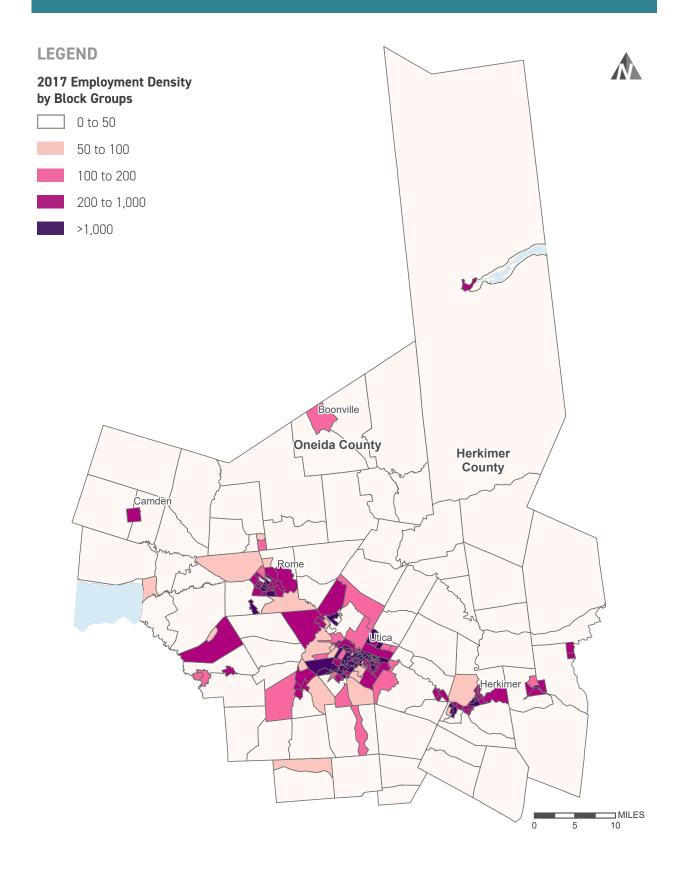
A different approach was taken to forecast total employment for each block group. Future-year employment forecasts at the county level are not available for the HOCTS region, as is the case for future-year population forecasts.

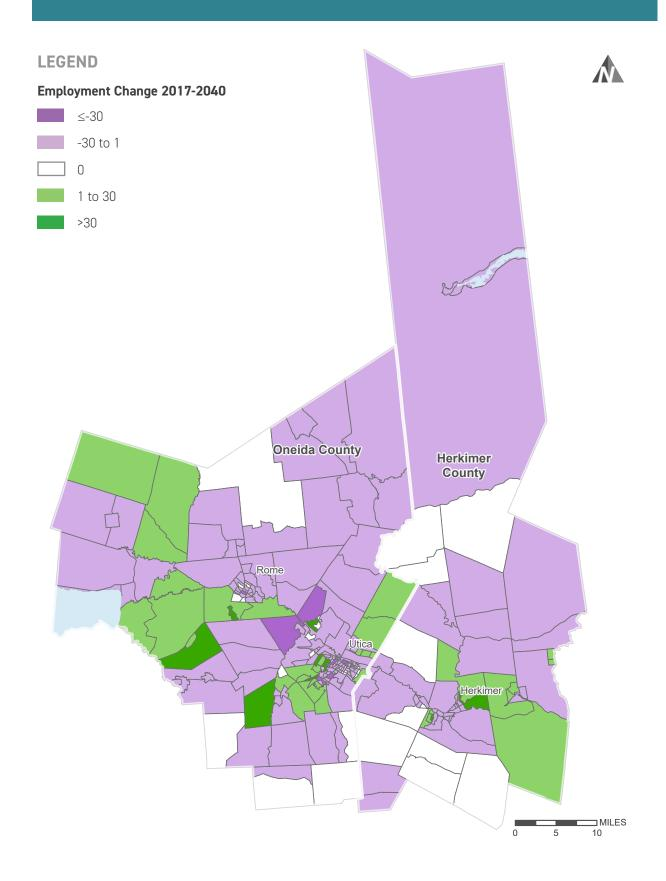
Therefore, the overall approach to forecasting employment was to project forward the trendline in each block group's employment level during the years 2010-2017, subject to smoothing to avoid unreasonable rates of growth or decrease within individual block groups. Employment levels for each block group in the HOCTS region were generated using the U.S. Census Bureau's "LODES" dataset¹.

Figure 4.5 shows the year 2015 pattern of employment levels by block group, and Figure 4.6 shows the forecasted changes by 2040. Regionwide, the projected trend in total employment is essentially flat, an increase of 0.1% between 2017 and 2040.

1 https://lehd.ces.census.gov/data/







section5 transportation system



HOCTS AS THE REGION'S TRANSPORTATION DATA MANAGER

One aspect of HOCTS' unique role is to manage a wide range of datasets and other resources about the region's transportation system. Going Places presents a high-level overview of the region's transportation system. More detailed data can be found on our website, at:

www.ocgov.net/oneida/planning/hocts

5.1 OVERVIEW

The main component of the transportation system in Herkimer and Oneida Counties is the roadway network, which is reflected in the large mode shares for automobiles (passengers) and on-road commercial vehicles (freight). However, alternative modes are becoming increasingly important in specific applications within the region and will continue to do so in the future as personal mobility evolves.

The great diversity in the HOCTS region's density of development is reflected in its transportation network. While the urban areas have well-developed road networks with challenges of preservation and maintenance of aging legacy infrastructure, other parts of the region are deep rural, with very different challenges such as poor connectivity to the road network and poor accommodation for non-motorized travel.

This section summarizes the current state of the region's transportation system and concludes with a brief discussion of the outlook for the future.

5.2 HIGHWAYS AND BRIDGES

The HOCTS region is home to approximately 4,400 miles of roadway, the vast majority of which is owned locally, with the remainder forming the County and State route networks that carry regional traffic (see Figure 5.1). There are 785 road bridges of over 20 feet in the region.

82% of commuters drive to/from work alone

The region's main Interstate Highway is I-90, the tolled New York State Thruway, which connects to Schenectady and Albany to the east and to Syracuse, Rochester and Buffalo to the west. The Thruway parallels the supporting state highways (NYS Routes 5 and 20), Erie Canal, and the CSX rail line through the Mohawk River Valley. This east-west corridor is designated by New York State as the Mohawk-Erie Multi-Modal Transportation Corridor (I-90 Corridor).

This corridor facilitates significant inter-regional east-west movements. However, it also serves as a barrier to north-south mobility, with the road crossings serving as bottlenecks. Because there are relatively few north-south roads that cross the east-west corridor, they carry heavy traffic volumes. The I-790 crossing of the east-west corridor carries more traffic than any other road segment in the region, at 56,000 vehicles/day as of 2016.

Regionally significant state highways include the North-South Arterial (comprised of NYS Routes 5/8/12) through Utica, NYS Route 49/365 connecting to Rome, US Route 20 through the region's southern portions, NYS Route 13 in western Oneida County connecting north and south routes of NYS Routes 8 and 12, and NYS Routes 5 and 5S which parallel the Thruway.

Vehicle-miles of travel on the region's roadways increased by 1% in 2017, the most recent data available.

The conditions of road pavement and bridges are routinely monitored in the HOCTS region, to support infrastructure owners making informed decisions about priorities for rehabilitation. As of 2016,

61% of non-NYS federalaid roads in Herkimer County were rated "good" or better, as compared to 79% in Oneida County. As has been seen throughout New York State, there have been isolated instances of bridges in the region being closed due to severe deterioration.

Major projects undertaken to improve the region's road network in recent years include the North-South Arterial Viaduct Replacement (which included bicycle and pedestrian improvements), and the

ongoing construction of the NYS Route 5S Safety Project in the City of Utica.

HOCTS' road network is not subject to systemic area-wide congestion as is the

case in many larger or fastergrowing regions, meaning a less intense trade-off between allocating road space for automobiles versus alternative modes.

Preservation of the roadway network in the HOCTS region, to allow it to continue to function appropriately and support economic and community development, is planned to account for the vast majority of transportation investment in the region through 2040. In addition to

implementing cashless tolling statewide. The five interchange toll plazas in the HOCTS region, NYS Thruway Exits 29A, 30, 31, 32, and 33, will all be outfitted with automatic gantries as part of the cashless tolling project. The east-west roadways in the Mohawk River Valley that parallel the Thruway in much of the HOCTS region present an attractive opportunity to re-think the Thruway's connections with the region's arterial street network.

DEAK SEASON

Peak tourism

and construction

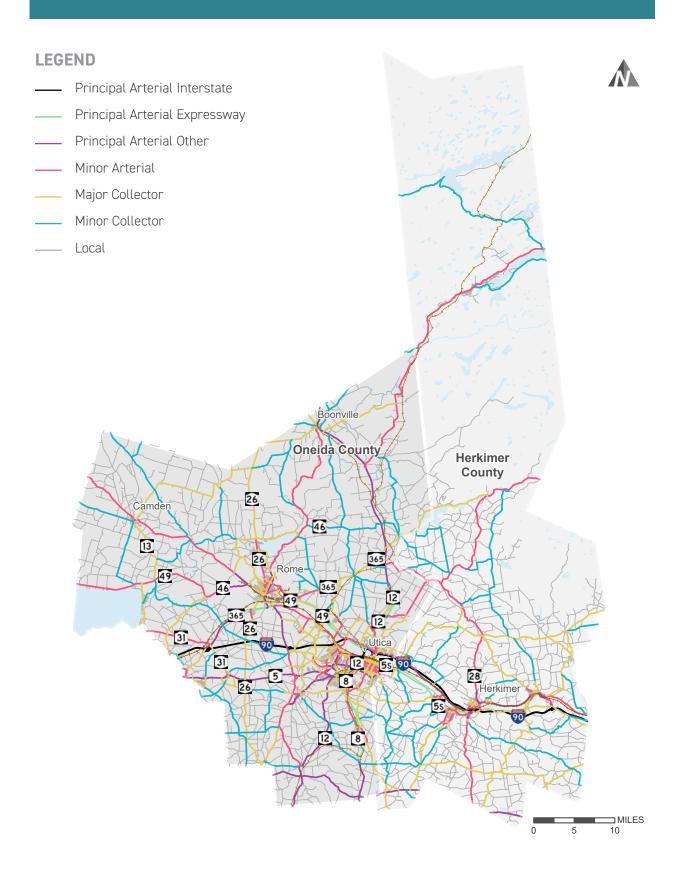
seasons overlap

in the HOCTS

region, complicating

The Thruway is currently

FIGURE 5.1: Roadway network in the HOCTS region





dedicated projects to improve non-motorized travel, HOCTS will also seek opportunities to incorporate Complete Streets principles during routine rehabilitation projects, so as to balance support of automobile travel and alternative modes.

The highway network in Herkimer and Oneida Counties faces a number of issues in coming decades, however, beyond preserving the existing system of roads and bridges. Hardening infrastructure to withstand increasingly frequent extreme weather events beyond those historically experienced is a growing priority, with floods in the 2010s having destroyed roadways, bridges, and other critical infrastructure in the region. Other priority issues include identifying how the road network can optimally be adapted to maximize the benefits of new technologies such as electric vehicles and autonomous vehicles.

Enhancing safety will also be a priority; in 2017 there were 27 deaths on HOCTS-region roads. HOCTS has agreed to support NYSDOT's statewide goal of reducing the number of fatalities and serious injuries from crashes (see Sections 5.8 and 6).

An issue unique to HOCTS' social and economic context is the presence of Agricultural Equipment (sometimes horsedrawn) on roadways. In addition to the safety issues of slow-moving agricultural equipment operating in mixed traffic, the weight loads of the equipment, and distinctive wheel design of some agricultural equipment can lead to premature wear and tear of the roadway surface. Data is very limited, however, thus HOCTS proposes to

"The Regional ITS Architecture covers services across a broad range of ITS, including traffic management, transit management, traveler information, emergency services, archived data management, and maintenance and construction operations."

Mohawk Valley Regional ITS Architecture (2010)

undertake a comprehensive study of this issue (see project listing in Section 8).

Managing the region's roadways requires a combination of technology and local knowledge. The modern iteration of this is captured with Intelligent Transportation Systems (ITS). ITS have been implemented across the HOCTS region, guided by the Mohawk Valley Region's ITS Architecture. The regional ITS Architecture was published in 2010, and is now nearing the end of its 10-year horizon. The New York State Energy Research and Development Authority (NYSERDA) sponsored a study published in summer 2019 with detailed recommendations for ITS investment in seven corridors in Oneida County. Funding is now sought from NYSERDA for a similar study in Herkimer County, as well as implementing the recommendations in Oneida County.

Finally, while traffic congestion in the region is quite limited from a systemwide perspective, spot congestion exists at specific times (morning and evening commuting) and places (cultural and sporting venues) and will continue to in the near-term.



NYSDOT published the State's Transportation Asset Management Plan (TAMP) in June 2019.

The TAMP highlights the importance of Life Cycle Planning and Risk Management practices for the State's transportation infrastructure assets. It noted that six bridges in the HOCTS region are part of the State's "Critical Bridges over Water" program.

The TAMP presents scenario analysis of how the State's Bridges and Pavement conditions would vary by future funding levels.

TAMP envisions NYSDOT taking the following approaches to asset management:



Improve the quality of investment decisions



Leverage existing data and tools



Establish collaborative relationships



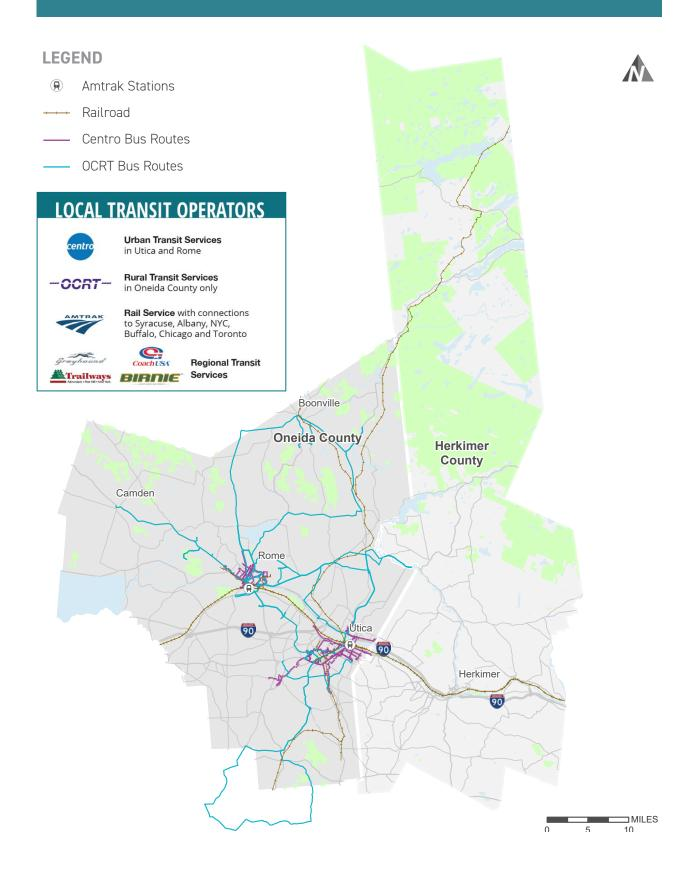
Employ asset management guidance developed by the American Association of State Highway and Transportation Officials (AASHTO)



Adopt a systems approach



FIGURE 5.3: Public transportation services in the HOCTS region



of commuters walk or bike to/from work regularly



FIGURE 5.4: Bikesharing station along NYS Route 825 in the vicinity of the Griffiss Business and Technology Park

5.3 BICYCLE AND PEDESTRIAN

The walking or bicycling experience in the HOCTS region varies. Acknowledging this, HOCTS and its planning partners continue to pursue opportunities to make improvements. Walking and cycling are effectively emissions-free, helping reduce energy consumption and vehicle miles of travel.

Beyond the network of sidewalks (mainly in urban portions of the region) and shoulders of roadways (which can be dangerous for pedestrians in some circumstances), the HOCTS region contains ten dedicated multi-use trails, depicted in Figure 5.2. A general weakness of the trails is the limited connectivity between them; much of the trails are effectively disconnected segments rather than an interconnected network.

Efforts are underway to better connect the non-motorized network. Significant improvements include the NYS designated Empire State Trail, which incorporates the Erie Canalway Train and portions of NYSDOT's network of signed bicycle routes, to create a continuous trail network of over 700 miles spanning New York

State east to west and from the Canadian Border to New York City. Continuing to improve connections between the trail network is a priority for HOCTS, and has therefore been identified as a Need (see Section 8).

Incorporating Complete
Streets principles into
roadway reconstruction cycles
is another opportunity to
improve the quality of life in
the region and promote the
use of non-motorized modes.
Over ten municipalities in the
HOCTS region have formally
adopted Complete Streets
policies, and HOCTS fully
supports these efforts.

5.4 PUBLIC TRANSPORTATION AND NEW MOBILITY

Multiple operators provide transit service in Herkimer and Oneida counties to differing market segments, ranging from rural services (e.g. Oneida County Rural Transit's system) to Centro's urban routes in Rome and Utica, as well as inter-urban services by private operators. Figure 5.3 shows the extent of the region's fixed-route bus network.

A growing issue is the need for ensuring public

"The state of pedestrian infrastructure in OC [Oneida County] is terrible, you can't walk anywhere without putting your life at risk. There is opportunity in Downtown, Rayhill trail, and canal but it is underutilized/lacking."

"I live too far from work to bike or walk; I'd need a shower at work. In addition, weather is too uncertain for me to walk or bike the six miles. I could walk and then have to walk home in a thunderstorm. Perhaps snowmobiling would be an option for some people who live in Lee and work in places accessible by snowmobile trail."

--Comments received from members of the public during the development of Going Places

"Complete Street practices must be recognized as an opportunity when maintaining existing infrastructure."

> --City of Rome 2018 Comprehensive Plan

THE ERIE CANALWAY

- The Erie Canal played a foundational role in shaping both the transportation network and the economic activities of Herkimer and Oneida counties.
- Today the Erie Canalway National Heritage Corridor (designated in the year 2000) connects the 234 cities, towns and villages that the canal system traverses.
- ➤ The canalway system balances between conservation and moderate intensity development, particularly in support of tourism activity. It also provides a corridor that facilitates non-motorized travel.
- In order to support further development of the potential for water-based tourism on the Erie Canal, we have identified a Need to upgrade the publicly owned Ilion Marina (See Section 8).

of commuters take transit to/from work regularly

transportation access to major employment sites located outside the urban core. HOCTS is currently performing a detailed study of the region's bus services, which is expected to produce actionable recommendations for realignment of the system. A large component will be developing a branding and marketing campaign to inform people and attract them to use transit service. This study is slated for publication in 2020.

HOCTS has identified a need to better integrate between the public transportation network and non-motorized, active transportation modes. The project listing in Section 8 therefore includes a proposed investment in bike racks for Centro's fleet of buses.

The major challenge for the region's bus services is structural deficiencies in capital and operating funding. The consequence has been fare increases and service cuts. HOCTS' focus is to increase ridership

In recognition of the FAST Act's heightened focus on inter-city bus services, HOCTS has for the first time included questions about inter-city buses in the survey undertaken as part of this LRTP update (See Section 9).

through partnerships and new alignments of services. Efforts to increase ridership will reduce funding deficiencies and promote transit as a viable travel option for people.

MPOs work with human service agencies and public transport operators to develop a coordinated service plan. HOCTS performs these responsibilities through the work of the Transportation Coordination Committee, which has a membership of some 40 partner agencies. The largest provider of human services transportation in the region is the private operator Birnie Bus Services, Inc., which operates under contract with numerous human service agencies.

Inter-city bus services that connect the HOCTS region to external points operate to Union Station in downtown Utica, with destinations served including Albany, New York City, Syracuse, and Buffalo. The operators of these services include Birnie Bus Services, Coach USA, Greyhound, and TrailwaysNY.

An emerging trend is the deployment of "New Mobility" or "Shared Mobility" services, in which travelers can access a vehicle for short-term use. Bike sharing is available in Utica and Rome (see Figure 5.4). Also, in 2017 New York State legislation enabled Transportation Network Companies (TNCs) to provide ride hailing services in upstate NY, with private operators now serving the HOCTS region.



FIGURE 5.6: New York Unmanned Aerial System Test Site, at Griffiss International Airport

While the two-county region has yet to see the rapid growth of micromobility (dockless bike shares, electric bikes, e-scooters, etc.) that has been experienced in some larger metropolitan areas, HOCTS is aware of the national trends. As such, HOCTS plans to undertake a detailed study of the potential for micromobility of various forms to play a contributing role achieving the region's mobilty and transportation goals, and the enabling actions that HOCTS and its partners can take in support.

5.5 RAIL

The HOCTS region was historically served by streetcar services locally and regionally by passenger rail services. Today passenger rail service is provided in the form of Amtrak's inter-city Empire Corridor operations from the Rome and Utica stations. Three freight rail operators are active (see Figure 5.5), with CSX owning the mainline rail lines in Herkimer and Oneida Counties.

While there have been proposals for highspeed passenger rail along the Albany to Buffalo corridor that passes through Herkimer and Oneida counties, there are currently no active plans for a project of this type.

In addition to the region's regular passenger rail services, the Adirondack Scenic Railroad operates seasonal tourist trains from Utica to points north, including Remsen, Thendara, and Big Moose.

The region's three freight rail operators are:

- which operates the major east-west corridor along the Mohawk River Valley;
- NYS&W (New York, Susquehanna, and Western) The Class

2 railroad which connects from Utica towards the southeast, to Binghamton and intermodal transfer facilities in northern New Jersey's port district;

 MA&N (Mohawk, Adirondack & Northern), a short line railroad connecting between the CSX main line and points to the north and west, including the Griffiss Technology Park.

5.6 AVIATION

There are several aspects of air travel in and around the HOCTS region.

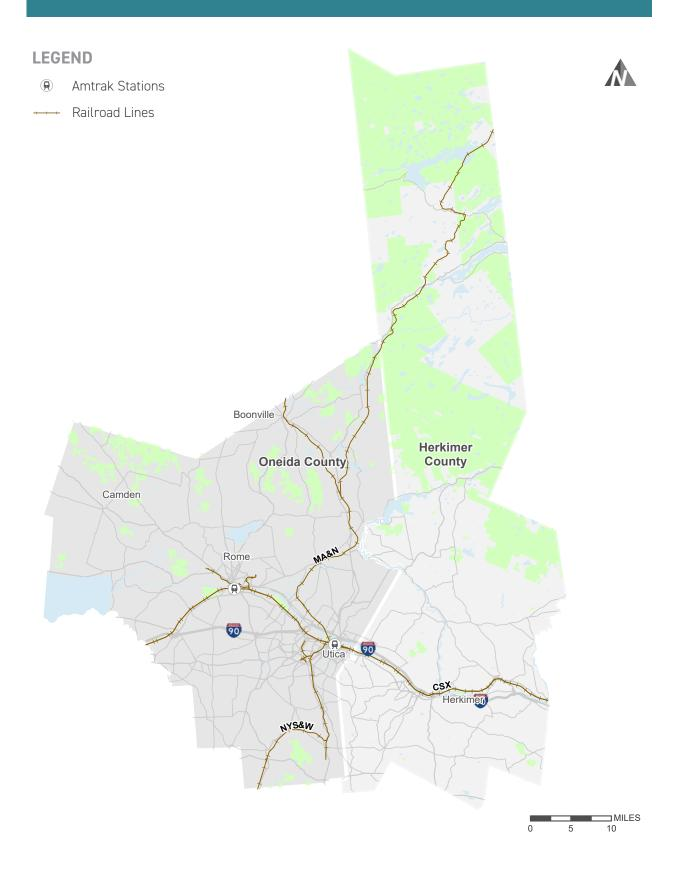
Proximate major commercial airports are located in Syracuse (to the west) and Albany (to the east), providing passenger service to national and international destinations.

Griffiss International Airport in Rome has undergone investment in recent years, as it transitions to serve the region's 21st century needs. The former Air Force base currently operates as a general aviation facility and is incorporated in the Griffiss Business and Technology Park (see Section 4).

"Please fix the Rome train station!"

--Comments received from members of the public during the development of Going Places

FIGURE 5.5: Rail corridors in the HOCTS region



Griffiss' specialized resources led to it being selected by the federal government as one of the nation's six unmanned aircraft (i.e. drones) test sites. This unique facility, now the Griffiss International Airport Unmanned Aircraft Systems Test Site, (see Figure 5.6), presents an opportunity to leverage the region's transportation infrastructure to support the 21st century industrial sector and beyond.

5.7 FREIGHT

Movement of freight has taken on increasing focus in recent federal transportation legislation. New funding opportunities and programs focused on goods movements have been created at the federal level, along with requirements that MPOs place greater emphasis on freight.

New York's 2019 Freight Plan forecasts freight movements to increase statewide by nearly 50% during the period 2012-2040, with truck travel remaining the dominant mode at roughly 85% of tonnage. Interstate 90 through the HOCTS region is a designated Corridor Segment of NYS' Freight Core Highway Network.

Figure 5.7 shows where industries that generate high levels of freight activity are situated in and around the two-county region. Concentrations can be seen in Rome and Utica, as well as along corridors immediately to Utica's south and west.

In early 2019, a 925,000 sq. ft. distribution center for Tractor Supply Co. opened in Herkimer County off of NYS Route 5S. Employing upwards of 350 people, the warehouse will service retail stores throughout the northeast. This is

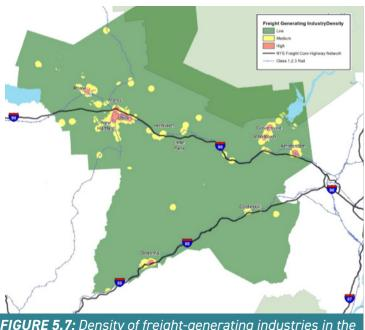


FIGURE 5.7: Density of freight-generating industries in the Mohawk Valley. (Reproduced from NYS 2019 Freight Plan)

NOTE: Area shown includes but is larger than the HOCTS region.

the largest economic development in Herkimer Conuty in the past 30 years.

Freight-dependent land uses are closely linked with HOCTS' transportation network,

particularly the east-west Thruway (I-90) and CSX rail line, and to a lesser extent the North-South Arterial and other north-south corridors such as NYS Routes 8 and 12. The region is home to logistics centers for retailers such as Family Dollar, Tractor Supply, and Wal-Mart.

The 2019 NYS Freight Plan programs approximately \$19M in combined

In September 2019, Cree, Inc. announced plans to build a new 480,000 sq. ft. silicon carbide device manufacturing facility in Marcy, which will be the largest such plant globally. Advanced manufacturing facilities of this type that the region seeks to attract tend to have freight-intensive profiles.

NEW YORK STATE'S TOP FIVE FREIGHT COMMODITIES (BY TONNAGE):



Nonmetallic Minerals (Aggregate, sand, gravel, etc.)



Secondary Traffic (Eg: retail & warehouse goods)



Food and Related Products



Petroleum and Coal



Concrete, Clay, and Glass

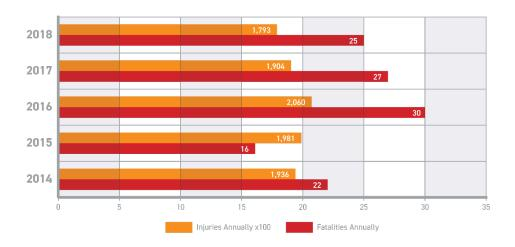


FIGURE 5.8: Traffic fatalities and injuries annually in the HOCTS region

federal funding (through the National Highway Freight Program) and NYS funding to increase vertical clearance and replace the Route 8 bridge for the NYS Routes 5/8/12 interchange in the town of New Hartford and the City of Utica.

The HOCTS region is landlocked, thus has no direct seaport access for international trade. HOCTS does have designated coastal land due to the Erie Canal and NYS Barge Canal running through the center of the two counties. There have been recent efforts to bring one or more "inland ports" to Central or Western New York State. This would involve shipping containers being moved by rail, rather than truck, between the Port of New York/New Jersey and the new specialized inland facilities. HOCTS will continue to monitor such efforts, which have the potential to impact freight movements across the region.

5.8 SAFETY AND SECURITY

Safety on the transportation network occurs from the combination of engineering, education, and enforcement. It is a top priority for the transportation system

within Herkimer and Oneida counties, as it is both statewide and nationally. Thus, many of the HOCTS region's projects include elements to enhance safety (see Section 8).

New York's current (2017-2022) Strategic Highway Safety Plan expresses the goal of reducing fatalities and serious injuries by two percent annually.

The HOCTS region experienced 25 motor vehicle fatalities in 2018 (see Figure 5.8). This compares to an average of 24 annually for the years 2014-2018. There has been a year-on-year declining trend since 2016's 30 fatalities.

HOCTS works closely with partners to improve traffic safety, including NYSDOT, the Oneida County Sheriff's Office, NYS Police Troop D, local law enforcement agencies, and the Safety Working Group of the NYS Association of MPOs.

Safety measures are typically components of transportation enhancement projects in the HOCTS region. Measures frequently include:

- · Improved signage;
- Street lighting;
- · Reflective pavement markers;

EMPHASIS
AREAS OF NEW
YORK STATE'S
STRATEGIC
HIGHWAY
SAFETY PLAN



Intersections (including at-grade rail crossings)



Lane Departure



Vulnerable Users



Age-Related



Road User Behavior



Speed

Roundabouts are given priority in New York State when evaluating potential intersection improvements.

Roundabouts are found in the HOCTS region at Oneida Square in Utica, and at various locations along the Marcy-SUNY Parkway and NYS Route 825 in the Griffiss Business and Technology Park (see inside back cover).

- Intelligent transportation system (ITS) technologies;
- New routings; and
- Roadway reconfiguration (including roundabouts).

Cyclists, pedestrians, and motorcyclists are particularly vulnerable users of the transportation system, with crashes involving them far more likely to lead to injuries and fatalities. In 2018, there were 27 injuries among cyclists and 82 among pedestrians, with three pedestrians fatally injured. In 2018, there were 27 injuries among cyclists and 82 among pedestrians. 3 pedestrians were killed. There were no cyclist fatalities in 2018, however there were two in 2017. There were two fatalities and 86 injuries among motorcyclists. Strategies to improve safety for vulnerable users include:

- Connecting the network of dedicated off-road trails;
- Grade-separating road crossings;
- Improving signage, signals, lighting, and pavement markings;
- Implementing bicycle lanes where physically separated trails are not feasible:
- New/rebuilt sidewalks, and improved winter plowing;

Rural portions of the road network present heightened risks for pedestrians, due to the lack of sidewalks and difficulty of justifying new sidewalk construction on the basis of traffic and statistical studies.

The NYS Strategic Highway Safety Plan notes that work zone fatalities/injuries have been trending upwards at the state level. The HOCTS region has invested in both portable

and stationary message boards to use in work zones. Also, plans for maintenance and protection of traffic (M&PT) during construction are routinely reviewed by the regional Traffic Operations Center.

Across New York State, safety among younger drivers has been improving while there has been an increasing trend in fatalities/injuries among older drivers.

In recognition of the user behavior aspect of road safety, the region actively supports NYSDOT's traveler information systems and participates in school and community safety programs.

In the mid- to longterm, Connected and Autonomous Vehicle (CAV) technologies have great potential to enhance road safety in the HOCTS region. HOCTS therefore plans to undertake a study of the opportunities and challenges of CAV technologies in Herkimer and Oneida Counties. Specific known challenges include the state of the broadband and cellular networks. The region's communications networks are less well-developed

"I feel to [be] feasible and safe, autonomous travel needs to be connected to a network to monitor oncoming vehicles. The area I reside in has no availability to consistent high speed network or cell signal"

"An autonomous car would be great for my mother who's visually impaired."

--Comments received from members of the public during the development of Going Places

"The effort to attain improved security, without unreasonably sacrificing mobility and reliability, requires a multifaceted approach"

--New York State's Transportation Master Plan for 2030



FIGURE 5.9: Electric vehicle charging stations at Rome City Hall are one of five sites where they can be found throughout the city

than in other parts of the country, leaving many populations disadvantages and vulnerable to being left behind.

Safety on the HOCTS region's transit systems is delivered through a systems approach, including driver training, two-way radios on board vehicles, and surveillance cameras.

Security was defined to be a distinct national planning factor through federal legislation in the year 2005 (See Section 1). HOCTS has previously defined security as "actions to deal with significant and unforeseen disruptions to the transportation systems.

In this area, this can include disruptions caused by weather events, as well as the more traditional security-related issues".

Security in the HOCTS region is characterized by close multi-jurisdictional coordination, involving entities such as the U.S. Department of Homeland Security, the NYS Office of Homeland Security, the NYS Department of Transportation, and law enforcement agencies at the federal, state and local levels of government.

State-level planning identifies bridges, tunnels, and railroads as security risks particularly relevant to the HOCTS region. Both Amtrak and the region's freight rail operators implement measures to enhance security, such as onboard security checks (on Amtrak) and risk reduction measures for freight railcars transporting toxic chemicals (for freight).

The New York State Police oversees the SAFENYS Terrorism Tips Hotline (1.800. SAFENYS), which allows the public to confidentially report observed suspicious activity on the transportation system.

5.9 ELECTRIC VEHICLES

HOCTS is committed to increasing the energy efficiency and sustainability of the region's transportation system, consistent with national and state goals (see text box).

One aspect of achieving a cleaner and more energy-efficient system is to increase vehicle electrification. This depends in part on EV charging infrastructure, which is within the purview of HOCTS (see Figure 5.9). However, it also depends in part on consumer behaviors and decisions by automotive manufacturers, which HOCTS has little ability to influence manufacturers.



NEW YORK STATE CLIMATE LEADERSHIP & COMMUNITY PROTECTION ACT

This landmark 2019 law commits NYS government to preparing a cross-sectoral Scoping Plan within the next three years, which will address: "land use and transportation measures aimed at reducing greenhouse gas emissions from motor vehicles," including "electrification of personal and freight transport".



New York State's Energy Plan highlights the potential for energy efficient transportation:

"Building a cleaner, more efficient, and sustainable transportation system is a critical component of the State's energy strategy.

A cleaner transportation system will include more vehicles using clean transportation fuels (especially plug-in electric vehicles [PEV]) on the road, public transportation systems that use less energy per passenger mile and provide enhanced service to a broader customer base, transportation management infrastructure that integrates the latest communications technologies to enhance traffic flow, and clean fuel infrastructure that supports and scales the use of these new technologies."

5.10 OUTLOOK

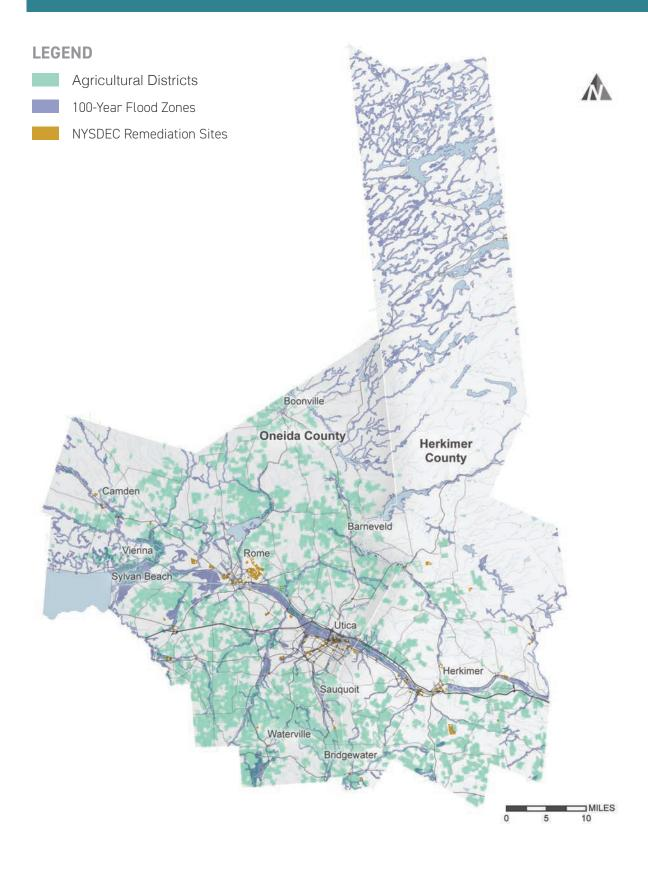
HOCTS' investment priorities are one of a wider set of factors that will determine the future of the transportation system in Herkimer and Oneida Counties.

This Plan has been developed with acknowledgment that other important factors include:

- Federal, state and local policies
 outside of HOCTS' purview, such as
 land-use decisions, energy, climate
 change policies, overall funding
 levels for transportation investment,
 and the types of financing
 mechanisms that are prioritized;
- Challenges of preserving the region's aging legacy transportation infrastructure;

- **Demographic shifts**, such as the unique demands an aging population may have for specific types of transportation services;
- Private-sector decisions, such as investment decisions and siting decisions for major employment centers;
- Economic growth rates and patterns, and the rapid growth in online retail and tele-commuting;
- Technological trends, such as the pace and nature of the rollout of Connected/Automated Vehicle technologies and shared/ micro-mobility services; and
- Resilience of the HOCTS region's infrastructure to extreme weather events.

FIGURE 5.10: Environmental Constraints





ENVIRONMENTAL MITIGATION

Recognizing that the transportation system can have adverse impacts on the environment, MPOs are required by federal law to account for the protection of or facilitate methods for the enhancement of the environment as part of their planning activities.

HOCTS addresses this by ensuring that environmental considerations are incorporated throughout the planning process.

At the highest level, avoiding and/or mitigating environmental impacts is one of HOCTS' organizational goals, meaning that it is considered alongside HOCTS' four other goals (see Section 3) when reviewing candidate projects that seek federal funding through HOCTS. HOCTS also recognizes and undertakes decision-making in accordance with New York State's statewide environmental commitments, including the Energy Plan and Climate Change policymaking (see Section 5.10).

Natural resource agencies are also included in HOCTS' stakeholder outreach efforts. An example of the multiple agencies HOCTS interacts with for environmental stewardship responsibilities can be found in the list of stakeholders that is included in Section 9.2, outreach efforts for Going Places. HOCTS maintains awareness of environmental constraints within the region through regularly updated databases of environmentally sensitive locations, including hydrography (flood zones and wetlands), agricultural districts, and brownfield/remediation sites (see Figure 5.10).

After a project to improve the region's transportation system has been selected to receive funding from HOCTS by programming onto the TIP, HOCTS' partners in the region undertake the required environmental analysis at the project level. Project-level planning, design, and construction activities consider the impact avoidance and mitigation requirements of both the federal National Environmental Policy Act (NEPA) and New York's State Environment Quality Review Act (SEQRA), as well as other applicable federal and state laws and regulations.

Projects listed in Section 8 as potential future projects will be undertaken in accordance with USDOT's Planning and Environmental Linkage (PEL) process. The PEL process is is designed to ensure that environmental goals are considered early in the transportation planning process.

section6 performance measures

"Each metropolitan planning organization shall establish performance targets... to use in tracking progress toward attainment of critical outcomes for the region"

--U.S. Code (23 CFR § 450.306)

6.1 NATIONAL PLANNING GOALS

Like all MPOs, HOCTS must take a performance management approach in carrying out the region's transportation planning and programming activities.

The seven specific national performance goals for the federal-aid highway program are:

- Safety To achieve a significant reduction in traffic fatalities and serious injuries on all public roads.
- Capital Assets Condition To maintain the highway infrastructure and transit capital asset systems in a state of good repair.
- Congestion Reduction To achieve a significant reduction in congestion on the National Highway System
- System Reliability To improve the efficiency of the surface transportation system.
- Freight Movement and Economic
 Vitality To improve the national freight
 network, strengthen the ability of rural
 communities to access national and
 international trade markets, and support
 regional economic development.

- Environmental Sustainability To enhance the performance of the transportation system while protecting and enhancing the natural environment.
- Reduced Project Delivery Delays To reduce project costs, promote jobs and the economy, an expedite the movement of people and goods by accelerating project completion

Federal regulations similarly require a performance management approach to advance the general policy and purposes of the public transportation program.

Transportation Improvement Programs and Long-Range Transportation Plans are required to include performance measurement targets for the following measures:

- Highway Safety Improvement Program and Highway Safety
- Transit Safety¹
- Transit Asset Management
- Pavement and Bridge Condition
- Systems Performance/Freight/ Congestion Mitigation and Air Quality Improvement Program

HOCTS overall strategy is to support statewide targets for the relevant performance measures in each of these four categories.

The statewide targets that HOCTS is committed to supporting are described in the remainder of this Section. As the federal Performance Measurement regulations are new to States and MPOs, NYSDOT sets statewide targets for all federally required

¹ The Transit Safety Performance Measure is not required for LRTPs/TIPs as of 2019. It will be required to be taken into account in HOCTS' future LRTPs/TIPs adopted or amended after July 2021.

PERFORMANCE MEASURE	BASELINE (5yr Statewide avg 2013-17)	NY STATEWIDE TARGET 2019	NY STATEWIDE TARGET 2020	
Number of Fatalities	1,084	1,086	1,040.4	
Rate of Fatalities per 100 million Vehicle Miles Traveled (VMT)	0.86	0.87	0.826	
Number of Serious Injuries	11,242	10,442	11,017	
Rate of Serious Injuries per 100 million VMT	8.89	8.39	8.709	
Number of Non-motorized Fatalities and Serious Injuries	2,736	2,716	2,626.8	

performance measures, after which the individual MPOs will have up to 180 days to either support the State's targets or adopt their own. HOCTS has chosen to support the statewide targets to date. At any time HOCTS can develop independent metrics, per federal regulations, and adopt targets independent of New York State. HOCTS programs projects in the TIP, and engages in planning activities, in a way that supports the NYS targets. In 2020, New York State will report progress against initial targets to the the U.S. Department of Transportation.

Further details about the Performance Measures can be found in the HOCTS 2020-2025 Transportation Improvement Program, which is accessible on the HOCTS website.

6.2 HIGHWAY SAFETY IMPROVEMENT PROGRAM (HSIP) AND HIGHWAY SAFETY

Via HOCTS Resolutions #2019-09 and 2019-21, HOCTS agreed to support the 2019 and 2020 safety performance measures shown in in the table above, based on five-year rolling averages.

During each TIP/STIP cycle, the extent to which candidate projects improve the safety of the existing transportation system is taken into consideration in the project selection process.

HOCTS' 2020-2025 Transportation Improvement Program has been reviewed and the anticipated effects of the overall program are that it will contribute to:

- Progress made in addressing the safety performance targets established by New York State.
- Progress toward achieving the established transit asset management targets.
- The National Highway System pavement and bridge condition performance targets established by New York State.
- The system performance and freight performance targets established by New York State.

ASSET CATEGORY Performance Measure	ASSET CLASS	USEFUL LIFE BENCHMARK (years)	2019 TARGET				
Rolling Stock							
Age - % of revenue vehicles within a particular asset class that have met or exceeded their	Bus	14	0%				
	Cutaway Bus	8	0%				
Useful Life Benchmark (ULB)	Over the Road	14	0%				
Equipment							
	Non-Revenue/Service Automobile	n/a	0%				
Age - % of non-revenue vehicles within a particular asset class that have met or exceeded their ULB	Trucks and other Rubber Tire Vehicles	8	0%				
	Maintenance Equipment	n/a	0%				
	Auto	8	0%				
Infrastructure	Infrastructure						
% of track segments with performance restrictions (as applicable)	Rail fixed guideway track	n/a	0%				
Facilities							
Condition - % of facilities with a condition rating below 3.0 on the FTA Transit Economix Requirements Model (TERM) Scale	Administration	3	0%				
	Maintenance	n/a	0%				
	Parking Structures	n/a	0%				
	Passenger Facilities	3	0%				
	Shelter	n/a	0%				

6.3 TRANSIT ASSET MANAGEMENT

In 2018, Centro established the transit asset management targets in the table above for Fiscal Year 2019. The "0%" values indicate that Centro's targets are for all of their assets in each category to be younger than the category's Useful Life Benchmark.

HOCTS Resolution #2018-08 committed HOCTS to supporting Centro's targets, through planning and programming actions that make progress toward achieving the targets.

6.4 PAVEMENT AND BRIDGE CONDITION

Statewide pavement and bridge condition targets for New York State are set by the NYS Department of Transportation. The two-year and four-year targets in the table above represent pavement and bridge conditions at the end of calendar years 2019 and 2021.

Through HOCTS Resolution #2018-19, HOCTS agreed to support the statewide targets in the table on the next page (top).

PERFORMANCE MEASURE	BASELINE (5yr Statewide avg 2012-16)	NY STATEWIDE TARGET 2-YR (2019)	NY STATEWIDE TARGET 4-YR (2021)
% of Interstate pavements in good condition	52.2%	46.4%	47.3%
% of Interstate pavements in poor condition	2.7%	3.1%	4.0%
% of non-Interstate NHS (National Highway System) pavements in good condition	20.4%	14.6%	14.7%
% of non-Interstate NHS pavements in poor condition	8.3%	12.0%	14.3%
% of NHS bridges by deck area in good condition	20.2%	23.0%	24.0%
% of NHS bridges by deck area in poor condition	11.7%	11.6%	11.7%

6.5 SYSTEM PERFORMANCE, FREIGHT, AND CONGESTION MITIGATION AND AIR QUALITY

Three performance measures within this category have been developed by the U.S. Department of Transportation's Federal Highway Administration (FHWA).

PERFORMANCE MEASURE	NY STATEWIDE TARGET 2-YR (2019)	NY STATEWIDE TARGET 4-YR (2021)
Interstate LOTTR % of person-miles on the Interstate system that are Reliable	73.1%	73.0%
Non-Interstate NHS LOTTR % of person-miles on the non-Interstate National Highway System (NHS) that are Reliable	N/A	63.4%
TTTR Index Index of Reliability of travel times for trucks on the Interstate system	2.00	2.11

These performance measures relate to System Performance and Freight. The reference in this category's title to "Congestion Mitigation and Air Quality" performance measures is not relevant to the HOCTS region, because the region is in air quality attainment status.

Two of the measures characterize congestion affecting all motorized vehicles and are related to FHWA's Level of Travel Time Reliability (LOTTR) metric.

The LOTTR measures are expressed as the percentage of person-miles traveled on the Interstate and non-Interstate National Highway System that are Reliable.

The freight performance measure that complements the all-traffic LOTTR measures is the Truck Travel Time Reliability Ratio (TTTR).

Through HOCTS Resolution #2018-19, HOCTS agreed to support the NYS statewide LOTTR and TTTR performance measures presented in the table below. As with the other performance measures described earlier in this section, HOCTS considers the System (LOTTR) and Freight (TTTR) Performance Measures in the project selection process for inclusion on HOCTS' Transportation Improvement Program.

reliability measing depth



Level Of Travel Time Reliability (LOTTR)

The LOTTR is defined as the ratio of longer (80th percentile) travel times to a normal (50th percentile) travel time.

A roadway segment is defined to be Unreliable if its LOTTR is 1.5 or greater during any of the time periods. Otherwise, it is defined to be Reliable.

LOTTR is calculated for each applicable road segment for four time periods:











Weekday AM Peak Hours

Weekday Midday Weekday PM Peak Hours Weekends

Overnigh

sures

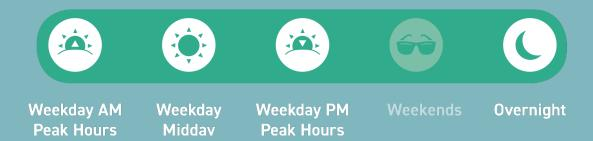


Truck Travel Time Reliability (TTTR)

The TTTR is defined as the ratio of longer (95th percentile) truck travel times to normal truck travel time (50th percentile).

The highest TTTR Index value among the five time periods is multiplied by the length of the segment, and the sum of all length-weighted segments is then divided by the total length of Interstate. This produces the TTTR Index performance measure.

The TTTR Index is calculated for each segment of the Interstate system over five time periods:



section7 financing

"The estimated lack of funding over time will likely take its toll on the road system and a decline in pavement quality is projected to take place".

--Previous (2015-2035) HOCTS Long-Range Transportation Plan

7.1 REQUIREMENTS FOR HOCTS' FINANCIAL PLAN

This section of the plan provides details on how the members of HOCTS will fund operations, maintenance, and improvements to the transportation system over the next 20 years. Sources of revenue for transportation and cost estimates are summarized below.

This section describes the basis for cost estimates, and matches those costs to forecasted revenues in each federal funding program in the FAST Act. It also provides detail on state and local sources that complement the federal grants and formula funding and sometimes serve as required matching funds for federal programs with cost-sharing requirements.

7.2 SOURCES OF TRANSPORTATION FUNDING

A variety of sources contribute funding for transportation.

Through a project's lifecycle, agencies fund the planning, design, and construction of transportation projects, plus the ongoing costs of maintenance and operations. Some funding sources can be only used for specific purposes according to federal or state law. HOCTS works closely with its member agencies and with its partners at the state and federal levels to align appropriate funding sources with the range of needs identified across the region.

In Going Places, HOCTS is required to demonstrate that there will be enough funding sources of each type to cover the anticipated costs of investment over the next 20 years.

7.2.1 FEDERAL FUNDING FOR TRANSPORTATION

The federal government is one of the region's most important sources of funding for transportation, providing approximately half of the total funds in the HOCTS region. About every five years, Congress passes an "authorization bill" that defines how and where funding can be spent for roads and highways, transit systems, and sidewalks and trails (all parts of the surface transportation system). The most recent is 2015'S FAST Act (see Section 1). The specific provisions of the FAST Act will need to be extended, revised, or replaced in a new authorization bill passed by Congress in 2020.

Each year, Congress passes an "appropriations bill" that sets the budget for that year across all the programs authorized by the FAST Act. The U.S. Department of Transportation (DOT) is responsible for ensuring the funding is distributed and used according to the laws passed by Congress. The U.S. DOT in turn is comprised of several administrations (or "agencies"). Those most pertinent to the HOCTS Planning Area include the following:

FEDERAL REQUIREMENTS FOR AN MPO'S FINANCIAL PLAN

Federal law (23 CFR § 450.324) and regulations governing Metropolitan Planning Organization (MPO) planning processes state that all Long Range Transportation Plans produced by MPOs include a financial plan with "estimates of costs and revenue sources that are reasonably expected to be available to adequately operate and maintain Federal-aid highways and public transportation" in the MPO planning area.

The financial plan:

 May include estimates of resources from both public and private sources;

- Shall include a description of potential financing strategies, for example bonds or other debt funded by tolling, pricing, other transportation user fees, or revenues from public private partnership arrangements; and
- May include examples of additional "illustrative" projects that would depend on availability of additional resources beyond those identified in the financial plan.

HOCTS Going Places LRTP must be "fiscally constrained," meaning the projected costs of implementing strategies in the plan must not exceed the revenues projected to be available to the region over the next 20 years.

- The Federal Highway Administration **(FHWA)** oversees programs related to the Interstate Highway System, the remainder of the National Highway System, and certain other local roads, bridges, and facilities that are "federal aid eligible" (meaning Congress has authorized federal funding to be spent on their construction, maintenance, or operation). Federal funding for roads typically flows to states, so the New York State Department of Transportation has the primary responsibility for allocating federal highway funding to its eleven regions, and then to Metropolitan Planning Organizations (MPOs) within those regions.
- The Federal Transit Administration (FTA) oversees most funding programs specific to public transportation. Transit funds typically flow directly to transit operators or to NYSDOT's Public Transit Bureau for specialized transit programs. In the HOCTS region, these operators are Birnie Bus Services, Inc. (contracted operator of Oneida County Rural Transit, on behalf of Oneida County) and CNYRTA (the operator of Centro).

 The Federal Railroad Administration (FRA) oversees programs related to heavy rail infrastructure. Class I rail operator CSX and the other operators in the HOCTS region are subject to FRA oversight and can receive certain discretionary grant funding and loan guarantees from the FRA.

Federal funds overseen by FHWA, FTA, and FRA can be used for specific purposes, including but not limited to the following:

- Highway safety improvements that help achieve a significant reduction in traffic fatalities and serious injuries on public roads (Highway Safety Improvement Program, or HSIP);
- Maintenance and improvement activities on the National Highway System that address the condition of pavement and bridges and address travel time reliability for people and freight (National Highway Performance Program, or NHPP);

- Projects to preserve and improve a federal-aid facility, including roads, highways, bridges and tunnels, pedestrian and bicycle infrastructure, and transit capital projects, including intercity bus terminals (Surface Transportation Block Grant Program, or STBG)
- Transit capital projects, preventive maintenance, some operating costs, and transit system planning and program administration (Section 5307 Urbanized Area Grants and Section 5340 Grants for High Density and Growing States);
- Replacement, rehabilitation, and purchase of buses, related equipment, and bus facilities (Section 5339
 Grants for Bus and Bus Facilities);
- Mobility for seniors and persons with disabilities, including financial assistance to private nonprofit groups in meeting the transportation needs of the elderly and persons with disabilities when the transit service provided is unavailable, insufficient, or inappropriate to meeting these needs (Section 5310 Grants for Enhanced Mobility of Seniors and Persons with Disabilities); and

 Projects and services to support rural transit, including capital costs, planning, and operating assistance; job access and reverse commute project; and the acquisition of transportation services in order to support public transportation in areas with an urban population less than 50,000 (Section 5311 Grants for Rural Access).

In addition to core formula funding programs and block grants, Congress periodically allocates money in the annual federal budget to discretionary grant programs. More generally, discretionary funds may become available at any point throughout the 20-year horizon from various levels of government. A recent example is NYSDOT's application in July 2019 for \$25 million in funding from the USDOT's discretionary BUILD (Better Utilizing Investments to Leverage Development) grant program for the rural and small urban category for the North Genesee Street corridor. HOCTS and its members will continue to actively seek such opportunities. and when awards are made will take actions accordingly when updating the HOCTS LRTP and Transportation Improvement Program.

TRANSPORTATION PERFORMANCE MANAGEMENT AND PROJECT FUNDING

As a condition for receiving federal funding, HOCTS and NYSDOT need to demonstrate to FHWA and FTA that they are planning and funding projects, maintaining infrastructure, and operating the transportation system in a way that supports national goals for the transportation system.

The national goals were defined by Congress (see Section 6.1), and both FHWA and FTA subsequently issued detailed regulations for how states, MPOs, and transit agencies need to monitor and report on their progress toward those goals.

In some circumstances, as with HSIP and NHPP funding, states and MPOs can lose flexibility in how funds are allocated to different types of projects if FHWA or FTA finds they are not making sufficient progress toward a national goal.

Section 6 discusses the national goals, the performance measures used to track and report progress, and the connection to how NYSDOT, HOCTS, and operators of public transit services in the region are planning and funding transportation projects, and otherwise working to advance the federal goals.

One potential source of funding is capturing a portion of the \$20 billion that leaves the State through the purchase of transportation fuels.

By capturing and investing a portion of this outflow, the State could generate revenue to increase economic activity, create jobs, and increase revenue generated under current tax structures—a "dividend" to the State and its residents from reduced oil consumption and the GHG emissions that cause climate change.

--New York State Energy Plan (2015)

7.2.2 STATE AND LOCAL FUNDING FOR TRANSPORTATION

About one-third of transportation funding in the HOCTS region is derived from state funds for roads, bridges, and public transit, and other state sources. Local sources, including local taxes, user fees like tolls and transit fares, and both financial and in-kind contributions from the private and not-for-profit sector, account for the remainder.

Typically, states and local governments need to provide "matching funds" to qualify for federal funding. That means, for example, if a federal funding source provides up to 80 percent of a project's costs, New York State and a local government in the HOCTS region would need to contribute a minimum of 20 percent of the project's costs. The New York State Legislature created the Municipal Streets and Highway Program, commonly referred to as the Marchiselli Program, as a means of assisting municipalities in financing the non-federal share of federally aided highway transportation projects. The Marchiselli Program is the primary state aid matching program for locally administered, FHWA-funded projects, contributing up to 75 percent of the required local match (meaning, in the example above, that the federal funds would contribute 80 percent of total project costs, Marchiselli Program funds would cover 15 percent, and local funds would need to cover the remaining 5 percent).

Three additional state programs fund transportation in New York State:

- The Modernization and Enhancement Program (MEP) provides funds for capital projects that are 100 percent state-funded. These are dedicated to upgrade and enhance public transportation systems and provide funds for innovative capital projects.
- The State Transit Operating
 Assistance (STOA) program
 provides funding to operate transit services in the HOCTS region.
- The Consolidated Local Street and Highway Improvement Program (CHIPS) assists localities in funding the construction, reconstruction, or improvement of local highways, bridges, highway-railroad crossings, and/or other local facilities. An Operation and Maintenance (O&M) direct grant component of CHIPS is funded from the New York State General Fund, while the Capital Reimbursement component is funded form the sale of New York State Thruway Authority bonds.

The New York State Thruway Authority is a public authority that derives most of its revenues from tolls and concession agreements at service plazas. Projects on the Thruway-owned facilities in the HOCTS region are funded by the Authority.

Local property taxes, excise taxes, and user fees (such as transit fares) fund the local share of state and federal projects, and these taxes and fees fund projects that counties, villages, cities, and towns in the HOCTS region undertake. Historically, municipalities in the HOCTS region have been able to fund

the local matching share of federallyfunded projects, and this financial plan assumes municipalities will continue to make adequate local funds available.

HOCTS members also partner with the private sector and institutions like colleges, economic development agencies, and not-for-profit organizations to plan, build, operate, and maintain transportation improvements. These entities can provide the local share of required matching funds for federal or state-funded projects, and they may fund operations and maintenance of transportation facilities and services. HOCTS members are exploring additional partnerships with the private sector in an effort to find new and expanding funding to address gaps in available resources. Finding new revenue sources is always challenging. Support may only be achieved if there is a belief that the existing funds are being spent efficiently and providers of new financing are convinced that the benefits of the transportation investment exceed the additional cost.

OTHER FUNDING SOURCES AND FINANCING TECHNIQUES

HOCTS is working with its partners in the private and not-for-profit sectors to identify innovative approaches to fund and finance transportation improvements, operations, and maintenance. Three approaches have emerged as the most viable, although HOCTS will be open to exploring any new transportation revenue sources to assist in implementing this plan and moving toward the county's vision and goals for transportation.

First, HOCTS is looking to build on a long history of partnering with the private sector and not-for-profit entities to fund capital projects and then operate and maintain elements of the transportation system. Developer contributions fund improvements to local, county, and state roads, sidewalks, bike infrastructure, and transit systems to accommodate the additional transportation demand generated by new housing, commercial and office space, and industrial development.

Organizations like health care provider groups, colleges and universities, and charities that fill gaps in transportation services for vulnerable populations are an important source of funding and volunteer resources for transportation. In the HOCTS region, an example of this is the Mohawk Valley Health System's sponsorship of the region's bike share program.

Funding can be up to 100 percent private, organizations can contribute to the local match for federally-funded projects, and/or they can assume responsibility for operating services and maintaining vehicles, bus stops on their properties, and other transportation infrastructure.

Joint development of transit infrastructure with private sector partners is a possibility in the HOCTS region.

Finally, national organizations like the American Association of State Highway and Transportation Officials and groups like the multi-state I-95 Corridor Coalition are exploring alternative transportation funding sources to replace or supplement the motor fuel tax. A leading candidate is "mileage- based user fees" that would charge motorists directly based on the miles they drive instead of indirectly via motor fuel taxes, which have been declining in purchasing power.

These fees can be flat per-mile fees, or they can vary based on time of day, type of facility or area where the miles are driven (e.g., limited access highway vs. local road or village center vs. rural area), or amount of congestion present at a given time. Mileage-based user fees can apply to all vehicles (cars and trucks), they can be assessed exclusively on vehicle fleets (such as taxis, vehicles operated for transportation network companies like Uber and Lyft, rental cars, or privately-owned fleet vehicles), they can apply only to all-electric vehicles

that pay no motor fuel taxes, or they can be voluntary opt-in programs for people and businesses who choose that option over motor fuel taxes, registration fees, tolls, or other user fees. Mileage-based user fees can be uniformly assessed regardless of income (like current motor fuel taxes), or they can be means-tested or assessed on a progressive scale matched to income and ability to pay.

The I-95 Corridor Coalition and others are exploring how to address trips that cross state and jurisdictional boundaries, how to allocate costs and revenues across different facility owners and operators, and how to collect and process payments, among other challenges.

7.3 RESOURCE FORECASTS

As this plan is being adopted, funding for transportation is in a state of transition. There is not sufficient funding from any source to cover the costs of preserving existing infrastructure, operating transit, and delivering other transportation services. Building and operating new capacity to improve regional connectivity and access is ever-challenging.

As noted above, the current surface transportation authorization law, the FAST Act, will expire in 2020. Congress has allowed disbursements from the Federal Highway Trust Fund to exceed receipts from tax revenues, leading to a shortfall that will need to be addressed through new revenue sources in the next five-year bill, or ever-increasing transfers from the General Fund (see sidebar on following page). New York State faces similarly dire forecasts as debt service and pension/ healthcare liabilities consume larger shares of available resources and the costs of construction, operations, and maintenance increase year over year.

The transportation community is debating many complex issues, such as how to ensure a safe, secure, and resilient transportation system in the face of

known and unknown risks, how to manage and maintain transportation assets such that their full value can be realized. how the government and the private sector should share risks, responsibilities, and profits associated with transportation investments, and how publicly- and privately-operated transportation services can coexist while ensuring equitable access to opportunity and responsible environmental stewardship. More broadly, it is becoming clear that regulations and tax policies can be designed to help address transportation needs while addressing the broader context of housing and development patterns; public health, equity and justice; the environment and climate change; and economic prosperity. HOCTS member agencies are monitoring local, state, and national conversations about potential changes to tax laws and regulations so the region can stay abreast of these changes and be prepare for them.

While these changes unfold, HOCTS is remaining conservative in its estimate of future available resources for transportation. This LRTP financial plan relies on the following assumptions:

- The source for the first five years of revenue estimates is the HOCTS Transportation Improvement Program (TIP) for Federal Fiscal Years (FFY) 2020-2024. The baseline for calculating resource forecasts for FTA programs are the FFY 2019 FTA apportionments published in the Federal Register.
- Balancing the possibility that
 Congress may support a new funding
 source for transportation against
 the likelihood that revenues from
 the federal gas tax will continue
 to decline, funding for all federal
 programs is assumed to grow no
 more than 2 percent per year after
 2024, which is consistent with HOCTS'
 2020-2024 TIP. If FHWA or FTA
 programs are significantly changed by
 Congress in the next authorization bill,
 this Financial Plan may be amended.

- The funding levels are projected; it is noted that in anticipation of the next major transportation legislation that will follow on from the FAST Act, federal funding is currently being done by continuing resolution.
- The following program-level growth rates between FFYs 2022-2023 and 2023-2024, sourced from HOCTS' 2020-2024 TIP, were assumed to continue on the same trend during the post-TIP period of this LRTP (FFYS 2025-2039):
 - NHPP: Increase at 0.13%/year
 - HSIP, STBG FLEX, and STBG-OFF: Held constant at 0%/year
 - Sections 5307, 5310, and 5339: Increase at 2%/year
- Growth rates in programming in the HOCTS region for the federal funding programs were also assumed to follow the same rates of increase as the available funds in each program.

- The baseline level for the post-TIP years is the 2024 TIP level for available funds in each program, and the average of the FFY 2020-2024 TIP level for programming (to account for the greater variability in the latter).
- Funding levels for New York State programs for highway and bridge construction, plus state transit operating assistance, also are assumed to increase at 2 percent per year after 2024. The post-TIP funding amount (for FFY 2025) is assumed to be the average of the TIP years plus 2 percent. The availability of Marchiselli funding (the source of the state match for federal grants) is contingent upon the annual budget/ appropriations process, but those funds are assumed to be available as they have reliably been in the past. The County match to NYSTOA is currently, and is assumed to be, provided by the private transit operator from its total operations.

THE FEDERAL HIGHWAY TRUST FUND

Federal excise taxes on gasoline and diesel fuel are the main sources of revenue for federal transportation programs. Tax revenues are deposited by the U.S. Treasury into the Federal Highway Trust Fund (HTF), the primary mechanism for directing federal transportation funding to states and local governments. Congress originally intended for gasoline and diesel taxes to sustain the HTF, but the taxes are not indexed to inflation, and Congress must pass a law in order to increase the taxes. Congress last raised the federal excise tax on gasoline in 1993, to 18.4 cents per gallon and 24.4 cents per gallon for diesel fuel, and the taxes have not been increased since.

As vehicles have become more efficient, and as construction costs have increased, payments from the HTF have begun to exceed revenues from gas and diesel taxes. Thus, Congress

transferred more than \$140 billion from the U.S. General Fund into the HTF from 2008 through 2019. The U.S. Congressional Budget Office (CBO) projects that the HTF will require an additional \$171 Billion in funding from the General Fund or other sources in order to remain solvent through Federal Fiscal Year 2029.

The future solvency of the HTF is a great source of uncertainty in projecting available revenues for the next 20 years. Congress, U.S. DOT, various states, and national organizations like the Association of Metropolitan Planning Organizations (AMPO) and the American Association of State Highway and Transportation Officials (AASHTO) are exploring new funding mechanisms to replace or supplement gas and diesel taxes so that the HTF can once again become a sustainable and reliable source of transportation funding.

- Local funding for the County transit system is held flat for 2020-2024, then increased by 2% for each of the subsequent 5-year blocks in this financial plan.
- In development of the TIP, NYSDOT provided the initial forecasts for FHWA programs, and for NYS Dedicated Highway and Bridge Fund. Oneida County, BBS, and CNYRTA, in the role of rural and urban transit operators, provided the forecasts for the FTA programs.
- Resource forecasts are generated for five-year blocks, as shown in the following Highway and Transit Fiscal Constraint table.

7.4 PROJECT COST ESTIMATES

Cost estimates for this plan are provided by program area, based on the general types of projects and strategies that are expected to be implemented in the HOCTS planning area over the next 20 years. This plan demonstrates fiscal constraint by ensuring that, in any given 5-year period, expected expenditures do not exceed the resources from funding programs listed above that can be reasonably expected to be available over the 20-year planning horizon.

Although, as noted above, all but a fraction of the available revenues for transportation are assumed to be directed to operations and maintenance activities, HOCTS has included illustrative capital projects in the plan that are in the planning process or are simply project concepts that may not have precise cost estimates at the time this plan is adopted. HOCTS members will work with partners to advance projects through the planning and development pipeline and make amendments to this plan and the TIP when appropriate.

Cost estimates for the projects listed in Section 8 were developed as appropriate to each individual project. Where project sponsors were able to provide cost estimates, these are the cost estimates

NEW YORK STATE DEPARTMENT OF TRANSPORTATION'S DISTRIBUTION OF HIGHWAY AND TRANSIT FUNDS

NYSDOT and local HOCTS members annually budget funds for operations and maintenance of transportation facilities including the federally supported system. In addition, both federal and state funds are provided to NYSDOT's operations and maintenance forces for betterments to the system. NYSDOT Region 2 budgets approximately \$5.0 million of State funding per year for preventive, corrective and demand maintenance on highways and bridges. HOCTS' 2020-2024 TIP includes approximately \$6.0 million in funding for local projects.

NYSDOT annually distributes Statewide Mass Transportation Operating Assistance (STOA) funds to approximately 130 transit operators. CNYRTA is the principal recipient of these funds in the HOCTS area. STOA is calculated based on a per passenger and per vehicle mile formula.

Programming amounts were developed in Year 2019 dollars. The funding tables reflect Year of Expenditure (YoE) adjustments, according to the inflation assumptions for programming state and local-let projects in NYSDOT's Program Support System (PSS).

HOCTS is included in NYSDOT Region 2, which also includes Hamilton, Fulton, Madison, and Montgomery Counties beyond Oneida and Herkimer counties. The Going Places LRTP has been prepared in consultation with Region 2 staff to determine expected funding availability. NYSDOT, as the direct recipient for federal transportation funds, has considerable latitude in the distribution of funds and formulation of programming strategies.

shown. For the Bridge Replacement and Pavement Rehabilitation system-level items (Projects S1 and S2), average annual expenditure in HOCTS' current TIP in these categories over the next 5 years was escalated by 2 percent per year after 2024 and summed over the 20-year period. For illustrative projects where cost is not presently knowable, this is noted in the Project Listing.

A number of the items in the Project Listing are planning studies to be undertaken by HOCTS and member agencies. Revenues to conduct planning studies in the HOCTS region average about \$450,000 per year, which provides sufficient revenues to fund anticipated planning studies.

7.5 FISCAL CONSTRAINT

NYSDOT Region 2 provides HOCTS with current financial and schedule data for existing projects and estimates of funds available for programming over the next TIP period. This begins the cyclical TIP development processes in a constrained manner. Federally-aided local highway projects on the TIP are already fiscally constrained to the federal and state funds not already programmed in the TIP period. Available funds are allocated based on need, priority and other criteria, primarily through the TIP development processes.

To keep the TIP fiscally-constrained as amendments are processed, offsets are determined for cost increases and schedule changes. The search for an offset begins with the agency responsible for the project amendment. If no agency-derived offset is available at that level, the next place to look for an offset is within the overall program with the county, then within the entire MPO, then within all of NYSDOT Region 2. The Region 2 program as adopted, and as shown in the STIP, is fiscally constrained.

7.6 FINANCIAL TABLE

HIGHWAY AND TRANSIT FISCAL CONSTRAINT TABLE (in Year of Expenditure (YOE) Dollars)

	FFYS 2020-2024** FFYS 2025-2029		2029	FFYS 2030-2034		FFYS 2035-2039		TOTALS: FFYS 2020-2039		
FUND SOURCE	Antic. Fed. Funds Available	Antic. Programming	Antic. Fed. Funds Available	Antic. Programming						
National Highway Performance Program (NHPP)*	97,910,837	83,960,920	84,970,953	84,281,756	85,512,572	84,818,981	86,057,640	85,359,627	354,452,002	338,421,284
Congestion Mitigation Air Quality (CMAQ)	0	0	0	0	0	0	0	0	0	0
Highway Safety Improvement Program (HSIP)*	10,596,152	7,481,720	10,021,435	7,481,720	10,021,435	7,481,720	10,021,435	7,481,720	40,660,457	29,926,880
Highway Safety Improvement Program - Rail (HSIP RAIL)*	860,000	860,000	0	0	0	0	0	0	860,000	860,000
Surface Transportation Block Grant Prgm (STBG FLEX) - includes STBG RURAL, STBG SM URBAN*	88,673,960	87,890,720	88,743,570	87,890,720	88,743,570	87,890,720	88,743,570	87,890,720	354,904,670	351,562,880
STBG Large Urban (STBG LG URBAN)	0	0	0	0	0	0	0	0	0	0
STBG Off-System Bridge (STBG-OFF)	7,093,416	7,831,640	7,093,435	7,831,640	7,093,435	7,831,640	7,093,435	7,831,640	28,373,721	31,326,560
National Highway Freight Program (NHFP)	0	0	0	0	0	0	0	0	0	0
Urbanized Area Formula Grants (Section 5307)	12,260,607	10,644,000	13,536,716	11,299,930	14,945,638	12,476,046	16,501,203	13,774,571	57,244,164	48,194,547
Enhanced Mobility Services Seniors/ Individuals with Disabilities (Section 5310)	1,307,295	0	1,443,346	0	1,593,549	0	1,759,385	0	6,103,575	0
Public Transportation Safety Program (Section 5329)	0	0	0	0	0	0	0	0	0	0
State of Good Repair Grants (Section 5337)	0	0	0	0	0	0	0	0	0	0
Bus and Bus Facilities Program (Section 5339)	3,232,052	1,998,824	3,568,459	3,536,673	3,939,880	3,904,781	4,349,957	4,311,205	15,090,348	13,751,483
TOTAL (Highway)	205,134,365	188,025,000	190,829,393	187,485,836	191,371,012	188,023,061	191,916,080	188,563,707	779,250,850	752,097,604
% OF TOTAL (Highway)	92%	94%	91%	93%	90%	92%	89%	91%	91%	92%
TOTAL (Transit)	16,799,954	12,642,824	18,548,521	14,836,603	20,479,067	16,380,827	22,610,545	18,085,776	78,438,087	61,946,030
% OF TOTAL (Transit)	8%	6%	9%	7%	10%	8%	11%	9%	9%	8%
GRAND TOTAL	221,934,319	200,667,824	209,377,914	202,322,439	211,850,079	204,403,888	214,526,625	206,649,483	857,688,937	814,043,634

^{*} Anticipated Federal Funds represents regionwide target.
** Reflects amounts in FFY 2020-2024 TIP, effective October 2019

section8 project listing

"Funding for transportation infrastructure continues to be inadequate...most municipalities do not have the requisite funding to keep pace with growing infrastructure maintenance needs even with the availability of federal funding...numerous roadways are beyond maintenance treatments being effective, and deficiencies greatly affect the mobility and serviceability of the road."

--Previous (2015-2035) HOCTS Long-Range Transportation Plan

"...the federal government has not addressed the problem of not enough funding and too many transportation needs.

This transportation funding shortfall has been and continues to be documented by many national professional and advocacy organizations."

-- Current (2015-2040) Long-Range Transportation Plan for the Albany, NY region (Capital District Transportation Committee)

8.1 OVERVIEW

A consistent theme both nationally and across New York State is the structural divergence between resources available for investment in the transportation network and identified needs.

The HOCTS region is no exception to this trend of limited financial resources available for system enhancement. Going Places therefore proposes to allocate the vast majority of funding resources during the 20-year horizon to preserving the existing transportation network in Herkimer and Oneida Counties.

This is consistent with New York State's "Preservation First" principle for the State's transportation system.

8.2 HOCTS' PROCESSES FOR PROJECT PRIORITIZATION

HOCTS regularly undertakes a solicitation process for candidate projects. Most recently, this process was conducted in late 2018 into early 2019.

HOCTS' member agencies and partners first submit a project narrative and proposal worksheet for each candidate project. The proposals are then evaluated in a formal and open review process. This project prioritization process is guided by the extent to which each proposed project is consistent with the Goals identified in HOCTS' LRTP, as identified by the project sponsor and reviewed by HOCTS' members.

The list of projects included in the Transportation Improvement Program, and the year of funding for each project, is ultimately approved by resolution of HOCTS' Governmental Policy and Liaison Committee.

"Current levels of maintenance funding are inadequate to address all the needs of the existing system."

> --Current (2015-2050) Long-Range Transportation Plan for the Syracuse, NY region (Syracuse Metropolitan Transportation Council)

"The cost of operations and maintenance are estimated to consume all of the available funding beyond the current TIP. In fact, agencies are faced with the potential future need for disinvesting in a portion of the existing system and must consider if and how to plan for this potential."

--Current (2020-2045) Long-Range Transportation Plan for Orange County, NY (Orange County Transportation Council)

8.3 PROJECT LISTING

Some of the projects listed in this section are included in HOCTS' and New York State's Transportation Improvement Programs. However, most projects are not yet funded.

There is no intended priority in the order of projects in the listing that follows.

As noted in Section 7, projects identified as "illustrative" are deemed to be valuable investments, however financial constraints, regulatory limitations, and programming strategy require that these projects be held until adequate funding or programming capacity become available. Should additional resources materialize, these projects could be considered as candidates to include on a future Transportation Improvement Program. These projects are aspirational and are included consistent with federal regulation. As a formal matter, however, no HOCTS, NYSDOT, or federal action will be taken on an illustrative project until it is placed onto the current TIP.

The projects are grouped into categories, which identify the main types of outcomes that each of them are intended to deliver:

- State-of-Good-Repair/Resilience
 Projects that preserve the
 region's transportation assets,
 including hardening infrastructure
 against extreme weather;
- Connectivity Projects that would enhance the region's transportation network through new or improved facilities/services;
- Multimodality Projects
 that support alternatives to personal automobile use;
- Technology/System Management Projects that use new and established technologies to increase system efficiency;
- Accessibility Projects that improve access from the regional transportation network to strategic locations in the two counties.

PROJECTS IN THE **STATE-OF-GOOD-REPAIR/ RESILIENCE** CATEGORY

S1 BRIDGE REPLACEMENTS, ACROSS HERKIMER AND ONEIDA COUNTIES

SUMMARY

Conceptually this project would seek to maintain travel throughout the two-county region by rehabilitating or replacing bridge structures located on local or NYS Highways.

ISSUES
Right-of-way, easements,
environmental impacts, funding.

Using the allocation for bridge projects in the 2020-2024 TIP and escalating 2%/year, this item is estimated at \$500M - \$700M over the 2020-2040 LRTP time horizon.

TIMEFRAME
Continuous (short and long-term)

FUNDING SOURCE

S2 PAVEMENT REHABILITATION, ACROSS HERKIMER AND ONEIDA COUNTIES

SUMMARY

Conceptually projects would seek to maintain travel throughout the two-county region by rehabilitating pavements on local or NYS Highways.

! ISSUES Right-of-way, easements, environmental impacts, funding.

Using the allocation for pavement rehabilitation projects in the 2020-2024 TIP and escalating 2%/year, this item is estimated at \$500M - \$700M over the 2020-2040 LRTP time horizon.

TIMEFRAME
Continuous (short and long-term)

FUNDING SOURCE

MOHAWK VALLEY INFRASTRUCTURE RETROFITTING FOR RESILIENCY

SUMMARY

This project addresses the growing need to protect the HOCTS region's non-state federal-aid transportation infrastructure from increased intensity and frequency of severe weather events.

! ISSUES
Unpredictable storm impacts. Cost; some improvements involve altering infrastructure that was recently constructed.

\$ costs \$250K (for prioritization studies; construction costs not knowable at present)

TIMEFRAME
Continuous (short and long term)

FUNDING SOURCE
TIP/UPWP-PL/ MPP(FTA)

S4 AGRICULTURAL EQUIPMENT ON ROADWAYS

SUMMARY

Animal-drawn and specialized agricultural equipment on roadways in the HOCTS region are leading to premature degradation of roadway pavement as well as safety concerns. This project will seek to document existing demand patterns and user needs of these vehicle classes, establish where safety issues are most acute and roadway infrastructure is most susceptible to premature degradation, and identify mitigation strategies.

ISSUES
Funding, data; safety, right-of-way constraints, system-user education

\$ COSTS \$200K

TIMEFRAME Short-term

FUNDING SOURCE UPWP-PL

PROJECTS IN THE CONNECTIVITY CATEGORY



SUMMARY

Conceptually this project would improve the corridor with potentially additional travel lanes and improvements to intersection / interchanges.

ISSUES
Funding, with potential property
and environmental impacts

\$ COSTS
Illustrative project;
construction cost is estimated
at up to \$45.0 M.

U TIMEFRAME Long-term

FUNDING SOURCE
UPWP-PL

C2

PLANNING FOR GATEWAY ACCESS AT NYS THRUWAY EXIT 31/NORTH GENESEE STREET/UTICA-ROME EXPRESSWAY

SUMMARY

Conceptually this project would improve connections between the Utica-Rome Expressway (Interstate 790), the N.Y.S. Thruway (Interstate 90), and the local road network. This would improve access within the Mohawk Valley / Adirondacks, and Central New York, including major economic development sites and major tourism destinations.

ISSUES Jurisdiction/coordination; funding; high-speed E-Zpass statewide implementation, possible ROW/property/environmental impacts

COSTS

Illustrative project; this project has an estimated cost of \$40.5M

TIMEFRAME
Short-term: Planning & Environmental Linkage
(PEL) study will be undertaken in 2020

FUNDING SOURCE
TIP/UPWP-PL

ROUTES 5, 8, 12 & 840 INTERCHANGE

SUMMARY

The Route 5/8/12/840 Interchange Reconstruction Project will reconstruct the interchange to make improvements to the geometry of the interchange that will improve safety and mobility within the interchange.

ISSUES
Funding, with potential property
and environmental impacts

\$ COSTS Illustrative project; costs estimated at \$40M.

TIMEFRAME
Short-term for planning/
engineering studies; longterm for construction

FUNDING SOURCE

RAIL FREIGHT ENHANCEMENT STUDY

SUMMARY

This study would evaluate the potential for new or improved freight rail access to the CSX corridor within Herkimer County, to support economic development in both Herkimer and Oneida Counties, as well as provide an alternative means of access to bypass port congestion.

ISSUES
Funding, right-of-way,
property impacts,
environmental impacts

\$ COSTS Study costs are estimated at \$75K

TIMEFRAME
Short-term (to perform study); construction possible in long term

FUNDING SOURCE
UPWP-PL

C5

LOCAL ROADWAY SAFETY IMPROVEMENT PROJECTS

SUMMARY

This project would address issues such as high accident locations (HALs) or Americans with Disabilities Act (ADA) facilities. This would include identifying and addressing mobility, safety, capacity, intersection, pedestrian, and bicyclist needs and deficiencies, or rehabilitating pavement and improving ADA facilities to support community vitality and encourage economic development.

ISSUES Funding, right-of-way

\$ COSTS
Illustrative project; costs
estimated at \$7.5M - \$15M
(dependent on project locations)

TIMEFRAME
Short-term (to perform study);
construction possible in long term

FUNDING SOURCE

PROJECTS IN THE **TECHNOLOGY/ SYSTEM MANAGEMENT** CATEGORY

T1 INTELLIGENT TRANSPORTATION SYSTEMS (ITS) IMPLEMENTATION

SUMMARY

This project will address the technologyimplementation recommendations of Oneida County's recently completed Intelligent Transportation Systems Plan for 7 corridors, which was funded by NYSERDA.

ISSUES
Cost/funding; technology not fully mature

S COSTS

This project is estimated to cost approximately \$8M. Funding is sought from NYSERDA for a similar study in Herkimer County, as well as implementing the recommendations for ITS in the HOCTS region.

TIMEFRAME Continuous (short and long term); construction in years 0-5, 0&M in later years

FUNDING SOURCE
TIP/UPWP-PL

2 ELECTRIC VEHICLE CHARGING INFRASTRUCTURE

SUMMARY

This project will support construction of approximately five Level 2 public charging stations (est. at \$10,000/station) and one "DC Fast Charging" station (est. at \$80,000/station), as proposed in the Mohawk Valley Electric Vehicle Charging Station Plan.

- ISSUES
 Cost/funding; technology not fully mature
- \$ COSTS \$150K
- Short-term
- FUNDING SOURCE UPWP/PL

PROJECTS IN THE **ACCESSIBILITY** CATEGORY

A1 MODERNIZATION OF MARINA AND WATERFRONT FACILITIES

SUMMARY

This project would modernize marina and other waterfront facilities on the Erie Canal, throughout Herkimer and Oneida Counties, with possible enhanced facilities including electric charging for boat users, fuel tank replacement, and comfort stations. This would support water-based tourism and freight on the Erie Canal corridor.

- ISSUES

 Jurisdiction; environmental impacts; cost
- \$ COSTS
 Illustrative; would need feasibility study to determine project concept and costs
- TIMEFRAME Short-term
- FUNDING SOURCE
 UPWP-PL

A2

WAYFINDING ENHANCEMENTS

SUMMARY

This project will focus on enhancing wayfınding within the HOCTS region, to provide a clear identity for connecting to public facilities and move around member municipalities. It is anticipated that improved wayfınding would be particularly valuable for tourism, where out-of-area travelers typically are actively in need of relevant travel and facility information.

- ! ISSUES Funding, coordination
- \$ COSTS \$100K
- TIMEFRAME Short-term
- FUNDING SOURCE TIP/UPWP-PL

PROJECTS IN THE **MULTIMODAL** CATEGORY



FORT STANWIX NATIONAL MONUMENT CONNECTIVITY



This project will address multimodal connectivity and accessibility in the vicinity of the Fort Stanwix National Monument, and the center city of Rome.

! ISSUES Funding, historic resources, balancing between non-motorized and motorized modes

\$ COSTS Illustrative project; \$4-6M

US TIMEFRAME Long-term

FUNDING SOURCE
Illustrative – future
UPWP-PL



PLANNING FOR COMPLETE STREETS AND CONTEXT-SENSITIVE DESIGN

SUMMARY

This project will enable multiple small to moderate-scale planning studies to support the implementation of Complete Streets principles on the transportation network as ongoing maintenance/rehabilitation projects are undertaken. It will also support a program of educational outreach regarding best practices in Context-Sensitive Design applicable to the variety of road types in member municipalities.

! ISSUES Integration with existing roadways; available ROW; funding; coordination

\$ costs \$250K (for studies; capital or 0&M expenditure not knowable at present)

TIMEFRAME
Continuous (short and long term)

FUNDING SOURCE
TIP/UPWP-PL



PASSENGER RAIL SERVICE AND STATION ENHANCEMENTS

SUMMARY

This project addresses the need to better connect passenger rail service to communities in the region, at existing stations (Utica and Rome) or new stations, through multimodal networks including transit, bicycle, pedestrian, and trail facilities.

ISSUES Funding

\$ COSTS
Illustrative project

Ung-term

FUNDING SOURCE TIP/UPWP-MPP(FTA)



TRANSIT SERVICE RESTRUCTURING

SUMMARY

HOCTS is currently undertaking a major review of the existing transit systems in the region, in the interest of updating and enhancing service delivery, particularly with under-served populations and rural areas of the region. This project will support implementing the recommendations of this study.

Projects are unknown; ongoing study of the HOCTS region transit systems has yet to

make recommendations

\$ COSTS
Illustrative project; costs are not knowable at present

TIMEFRAME Short-term

FUNDING SOURCE
Illustrative – future TIP/
UPWP-MPP(FTA



BIKE RACKS ON TRANSIT SYSTEM VEHICLES

? SUMMARY

Install bus bike racks on buses in the HOCTS region. This will require review of vehicle maintenance facilities to support the fleet upgrade. The \$100K cost estimate is for materials and labor, not upgrading bus storage facilities.

ISSUES Funding

\$ COSTS \$100K

Short-term

FUNDING SOURCE
Future TIP/ UPWP-MPP(FTA)



MOBILITY MANAGEMENT COORDINATION

SUMMARY

This project will support activities that will aim to improve the range of options that residents have to access essential life needs, taking into account issues such as public health, social policy, and environmental elements. Outcomes will be developed through HOCTS' Transportation Coordination Committee, which is a network of human service providers and agencies.

ISSUES Funding

\$ COSTS \$150K

Short-term

FUNDING SOURCE UPWP-FTA/ Section 5311 & 5310



NON-MOTORIZED TRAIL CONNECTIONS



SUMMARY

This project provides resources for feasibility and planning studies to connect and close gaps in the non-motorized trail network within the HOCTS region, as well as trail maintenance.

- ISSUES Funding
- \$ costs \$100K
- TIMEFRAME
 Continuous (short and long term)
- FUNDING SOURCE UPWP-PL



PLANNING FOR MICRO-MOBILITY SERVICES



SUMMARY

This project enables a planning study to establish how emerging micro-mobility services can be most effectively implemented within the HOCTS region. Opportunities may range from micro non-motorized or motorized vehicles (e-scooters, etc.) through to ride hailing (possibly with autonomous vehicles), and van-type demand-responsive transit services. The study will evaluate vehicle sizing and technology, target market segments within member municipalities, and the range of options for service delivery.

- ISSUES
 Funding, private/public and interagency coordination, right-of-way
- \$ COSTS \$100K
- TIMEFRAME Short-term
- FUNDING SOURCE
 UPWP-PL/ MPP(FTA)



EDUCATIONAL OUTREACH FOR BICYCLISTS AND PEDESTRIANS



SUMMARY

This project supports continuous update of the Bicycle and Pedestrian Trail Guide as an outreach resource for encouraging non-motorized travel in the HOCTS region. It also supports programming, such as training for both municipal staff and the traveling public regarding transportation planning principles and land use management.

- ISSUES Coordination
- \$ costs \$50K
- Short-term
- FUNDING SOURCE UPWP-PL

section9 outreach

9.1 OVERVIEW

The LRTP is the guiding document for all the MPO's day-to-day activities. As such, there is a recognized need for heightened outreach efforts in the LRTP process, well beyond the public outreach efforts that HOCTS staff continually performs.

HOCTS Public Participation Plan¹ formalizes this commitment to enhanced public outreach during LRTP update processes. Going Places was thus developed with opportunities for public input at its core.

As noted in Section 1, outreach for the development of Going Places involved three tiers of engagement:

The first tier, which consisted of the members of the Technical Committee that guided the development of this Plan;

This new LRTP is in a more conversational format than HOCTS' previous LRTP, to make HOCTS' planning activities as engaging and accessible as possible for Stakeholders and members of the public.

The second tier, which consisted of external stakeholder entities that are impacted by HOCTS' transportation planning; and

The third tier, which was the general public of the two-county region.

This section describes the Outreach efforts to engage external stakeholders and members of the public.

9.2 STAKEHOLDER OUTREACH

Using HOCTS' Outreach assets (databases, contact lists, etc.) and input from the Technical Committee, potentially interested Stakeholders were identified and subsequently contacted via written correspondence. A total of 56 letters were sent to Stakeholders during Summer 2019 as part of this LRTP update.

The set of stakeholders contacted is (in alphabetical order):

- Adirondack Scenic Railroad
- Air Force Research Lab (AFRL) Rome NY
- American Association of State Highway & Transportation Officials (AASHTO)
- Amtrak
- Bagg's Square Association
- Boilermaker Committee

¹ https://www.ocgov.net/oneida/sites/default/files/hoctsmpo/PublicNotices/HOCTS%20PPP%20 update%202016%20v1.4.2%20FINAL.pdf




FIGURE 9.1: Open House #3 was held on 9/21/19 in the Main lobby of Union Station in Utica

- The Community Foundation of Herkimer and Oneida Counties
- Cornell Local Roads
- CSX
- Department of Environmental Conservation
- Department of Social Services (DSS)
- Defense Finance and Accounting Services (DFAS)
- Federal Aviation Administration (FAA)
- Federal Rail Administration (FRA)
- Federal Transit Administration (FTA)
- Fort Stanwix National Monument
- Governors' Traffic Safety Committee (GTSC)
- · Greater Utica Chamber of Commerce
- Griffiss Local Development Corporation (GLDC)
- Hamilton College
- Harbor Point Local Development Corporation
- · Herkimer County Chamber of Commerce
- Herkimer County Community College
- Herkimer County Industrial Development Agency (IDA)
- Herkimer County office of the Aging
- Herkimer-Fulton-Hamilton-Otsego BOCES
- Mohawk Valley Community College
- Mohawk Valley Economic Development Growth Enterprises (EDGE)
- Mohawk Valley Resource Center for Refugees (MVRCR)
- National Highway Traffic Safety Administration (NHTSA)
- New York State Department of Labor

- New York State Office of Homeland Security (NYSOHS)
- New York State Police
- NYS Association of MPOs
- NYS Canal Corporation
- NYS Office of Parks, Recreation
 & Historic Preservation
- Oneida County Industrial Development Agency (IDA)
- Oneida County office of the Aging
- · Oneida County Sheriff
- Oneida County Tourism
- Oneida County Traffic Safety Advisory Board
- Oneida Indian Nation of New York
- Oneida-Herkimer-Madison BOCES
- Pratt at MWPAI
- Public Transportation Safety Board (PTSB)
- Resource Center for Independent Living (RCIL)
- Standing Committee on Performance Management (SCOPM)
- SUNY Polytechnic
- Transportation Research Board of the National Academies
- Transportation Security Administration (TSA)
- U.S. Department of Homeland Security
- U.S. Fish and Wildlife Services
- United States Environmental Protection Agency (USEPA)
- Utica College
- · Utica Zoo
- Workforce Investment Board (WIB)

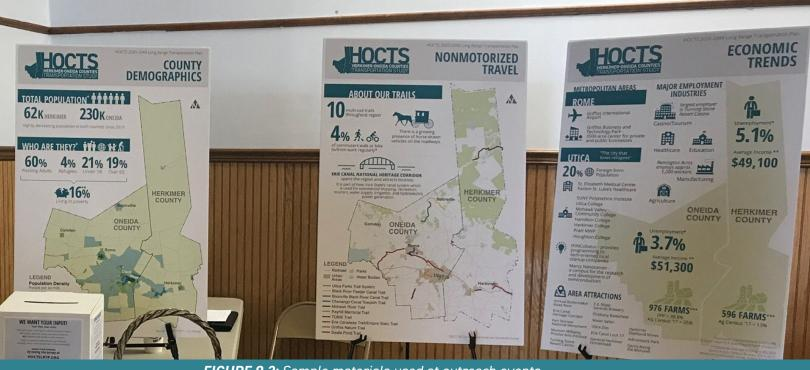


FIGURE 9.2: Sample materials used at outreach events

9.3 OUTREACH EVENTS

In-person Outreach events have traditionally been stand-alone Open Houses, where members of the public are invited to attend an event focused only on the project.

For Going Places, HOCTS selected a hybrid approach involving a combination of project Open Houses focused on Going Places, and "pop-up" booths at which HOCTS staff brought posters, survey materials, and brochures, and participated in community events hosted by other groups or agencies.

In the interest of maximizing accessibility, the outreach events were held at varied locations across the two-county region, as well as at different times of day and days of the week.

Three project Open Houses took place as follows:

- Open House #1, held 9/17/19: Herkimer College, Robert McLoughlin Center, Room 282-283, Herkimer, NY. 5:00 – 7:00 PM.
- Open House #2, held 9/19/19:
 Mohawk Valley Community College
 Rome Campus, Alumni College
 Center, Room 116, 1101 Floyd
 Avenue, Rome, NY. 5:00 7:00 PM.

 Open House #3, held 9/21/19: Boehlert Center at Union Station, Main Lobby, 321 Main Street, Utica, NY. 4:30 – 6:30 PM.

Four pop-up outreach booths were held at the following events:

- Herkimer County Office for the Aging/ NY Connects 2019 Senior Expo, held 8/23/2019: Herkimer VFW, 129 Mohawk St, Herkimer, NY. 10:00 AM – 2:00 PM.
- Utica Zoo: Public Free Admission Evening, held 8/26/2019: Utica Zoo, 100 Steele Hill, Utica, NY. 3:30 – 5:30 PM.
- Clinton Farmers Market, held 8/29/2019: Village Green, Clinton, NY. 10:00 AM – 2:00 PM.
- 2019 Festival Bluegrass, Bikes & BBQ, held 9/7/2019: Historic Canal Place, 590 Garden St. Little Falls. NY. 2:00 – 5:00 PM.

In the development of Going Places, the Pop-Up Events were found to provide greater opportunities to engage with the community.

HOCTS staff interacted with a combined total of 13 members of the public at the three Open Houses, and approximately 115 members of the public at the four pop-up outreach events.



Old HOCTS logo

New HOCTS logo

FIGURE 9.3: HOCTS logo redesign/update

9.4 REDESIGNED HOCTS LOGO

As part of the development of Going Places, the HOCTS logo was updated with a fresh, contemporary, modern look and feel.



FIGURE 9.4: Home page of www.hoctslrtp.org website, which hosted the LRTP survey questionnaire

9.5 PROJECT WEBSITE

A project website for Going Places was designed and launched at www.hoctslrtp.org (see Figure 9.4).



FIGURE 9.5: Stakeholder engagement during Complete Streets training cosponsored by HOCTS and New York Bicycling Coalition in August 2019

9.6 SURVEY

HOCTS routinely surveys members of the public as part of the Public Outreach aspect of LRTP update processes. In 2019, the LRTP's survey questionnaire² was updated from the questionnaire used in HOCTS' 2014 LRTP update, for general comparability with past editions. Innovations in the 2019 survey were:

• The online survey questionnaire was available in English as previously, and also translated into the five most commonly spoken languages among the region's Low English Proficiency (LEP) population (Arabic, Russian, Serbo-Croatian, Spanish, and Vietnamese). For speakers of languages other than these five, a note was available on the survey questionnaire to click to receive information describing how to request the questionnaire in their preferred language.

A total of 244 responses were received to the 2019 survey.
In 2014, 362 responses were received.

 Questions were added about interest in bike sharing, inter-city bus services, and autonomous vehicles.

The survey was made available both via an online questionnaire on the project website and in hard copy at all public outreach events.

A compilation of comments received from members of the public can be found in Appendix A.

For questions that were comparable with prior editions of the HOCTS survey, patterns of responses in 2019 were compared with historical responses from 2014. The overall agreement between the two set of responses was high, with all questions having a correlation of greater than 0.80. This suggests that there were not large shifts in public priorities in the HOCTS region in the past 5 years.

Highlights of the survey responses are presented in the remainder of this section. The survey questionnaire and a detailed summary of responses can be found on the HOCTS website.

² www.hoctslrtp.org/get-involved

RATINGS OF THE TRANSPORTATION SYSTEM (percent rating "good" or "very good")

Respondents ranked Highways (63%) and the Erie Canal (60%) most positively, and Sidewalks (19%), Air travel (25%), and Transit (25%) least positively.

2. PRIORITIES FOR IMPROVEMENTS (percent rating "very" or "somewhat" important)

Sidewalks (97%), Bridges (96%), Transit (95%) and Highways (94%) were identified as the highest priorities to be improved. The Erie Canal (71%) and Air Travel (77%) were the lowest priorities for improvement.

3. PRIORITY PROBLEMS (percent rating "very" or "somewhat" important)

The top problems to be addressed were found to be Pavement condition (99%), Pedestrian safety (98%), Access to businesses (96%), and High accident locations (95%).

Traffic congestion (75%), Travel time between destinations (83%), and Bicycle lanes (85%) were identified by survey respondents as the lowest priority problems, from the list presented to respondents.

4. IMPORTANCE OF PUBLIC TRANSPORTATION FACTORS (percent rating "very" or "somewhat" important)

Safety at bus stops and on buses (97%), Accessibility for the Elderly and the Disabled (97%), and Connections to other modes of travel (97%) were ranked as the most important public transportation factors.

Bicycle racks on buses (74%) was ranked as the least important of the factors presented to survey respondents.

5. IMPORTANCE OF PASSENGER RAIL FACTORS (percent rating "very" or "somewhat" important)

For passenger rail (i.e. Amtrak), Service reliability (98%) was ranked as the most important factor, and High-speed rail (82%) and Improved parking at stations (85%) were ranked as least important.

6. IMPORTANCE OF INTER-CITY BUS FACTORS (percent rating "very" or "somewhat" important)

This was the first edition of HOCTS survey that included a question about inter-city bus travel.

Service reliability (97%) and Frequency (97%) were identified as the most important factors for inter-city bus travel.

High-speed inter-city bus service (74%) and Improved parking at stations (79%) were identified as least important.

7. IMPORTANCE OF RAIL FREIGHT FACTORS (percent rating "very" or "somewhat" important)

Improving access to industrial facilities (84%) and Upgrading tracks to expand freight capacity (83%) were ranked highly, and Expanding local freight yard capacity (75%) was identified as a lower priority.

8. IMPORTANCE OF PEDESTRIAN FACTORS (percent rating "very" or "somewhat" important)

For pedestrian travel, Reducing conflicts with motor vehicles (82%) and Keeping sidewalks clear (80%) were survey respondents' most important factors.

Motorist education (61%) and Pedestrian education (63%) were the least important factors.

IMPORTANCE OF BICYCLIST FACTORS (percent rating "very" or "somewhat" important)

Road maintenance (98%) was ranked most highly as a factor affecting bicyclists, whereas Providing on-road bike lanes and Providing bike parking/bike racks (both 88%) were ranked as the lowest factors.

10. IMPORTANCE OF AIR TRAVEL FACTORS (percent rating "very" or "somewhat" important)

Low fares (95%) were identified as the most important factor, with Travel distance to airport (90%) ranked as the least important.

11. IMPORTANCE OF USES OF THE ERIE CANAL (percent rating "very" or "somewhat" important)

The Erie Canal performs a number of functions in the HOCTS region.

Flood control (97%) was ranked as the most important function of the Canal, with Freight/shipping (77%) as the least important function.

12. PRIORITIES FOR SYSTEM INVESTMENT (percent rating "very" or "somewhat" important)

Survey respondents were presented a set of elements of the transportation system, and asked to choose their priorities for investment.

The top priorities were Bridges (98%), Local Roads (98%), and Roads with the most crashes (98%).

The lowest priorities were Canal facilities (70%), Freight rail facilities (75%), Airports (77%), and Bicycle facilities/bike lanes (78%).

"Increasing familiarity with and/or exposure to [Autonomous Car] technologies seems like one of the best ways to reduce concerns and increase positive attitudes toward vehicle automation.

A deployment of a low-speed driverless shuttle in Minnesota in early 2018 found that 84% of passengers were apprehensive about AV prior to their ride, but 95% of passengers reported feeling safe during their experience."

-- Predictors of Attitudes towards Automated Vehicles: The Roles of Age, Gender, Prior Knowledge, and Personality.

Article published Dec. 2018 in Frontiers in Psychology.

ACCESSIBLE AT: https://www.ncbi.nlm.nih.gov/pmc/articles/PMC6315114/pdf/fpsyg-09-02589.pdf

13. WILLINGNESS TO USE ALTERNATIVE MODES FOR COMMUTING (percent saying they would use)

A strong majority of respondents (72%) said that they would consider taking an alternative to the automobile to travel to work.

The most frequently identified alternative mode to work was Transit (45%), with Bike share (5%) selected the least frequently.

Respondents were presented a set of reasons for traveling by personal automobile. The top reasons were Convenience (22%) and the Ability to get to a destination (16%)

14. WILLINGNESS TO PURCHASE OR RIDE IN AN AUTONOMOUS CAR (percent saying they would be willing)

Most respondents to the HOCTS survey were not positively inclined towards buying an Autonomous Car or riding in one. This finding of relatively high rates of concern about advanced vehicle technology is consistent with findings from other studies nationally.

Only 22% said that they would Definitely or Probably do so.

27% said Maybe, and 51% indicated that they Definitely or Probably would not buy or ride in an Autonomous Car.

BUILDING ON THE GOING PLACES INITIATIVE:

- HOCTS will maintain its focus on Performance Based Planning.
- HOCTS will publish a Transportation Atlas in 2020 for the first time.
- HOCTS will regularly update the region's UPWP and TIP documents, on the federally mandated timescales.
- HOCTS will adopt a new/updated Long-Range Transportation Plan no later than five years from the adoption of Going Places.



appendix a

public outreach/comment documents

This Appendix contains the following documents from the Going Places public outreach efforts:

- Letter sent to stakeholders announcing the LRTP update process and seeking input
- Press Release announcing the Open Houses
- Public Notice announcing the publication of the draft Going Places LRTP, initiation of the 30-day public review period, and the Public Hearing
- One written public comment received during the public review period
- Record of the Public Hearing
- Compilation of responses to public survey during 2020-2040 LRTP update process



METROPOLITAN PLANNING ORGANIZATION

Boehlert Center at Union Station 321 Main Street, Utica, NY 13501 Phone: 315.798.5710 E-mail: transplan@ocgov.net Director: Dana R. Crisino, AICP

To: XXXXXXXXXXX

From: Dana Crisino, Director, Herkimer-Oneida Counties Transportation Study

Date: July 30th, 2019

The Herkimer-Oneida Counties Transportation Study (HOCTS), carries out the federally-mandated transportation planning processes in Herkimer and Oneida Counties. The transportation planning effort is a comprehensive, continuous, and cooperative effort by local, state, and federal agencies for conducting transportation planning activities in the two counties. HOCTS also provides a forum for the identification of transportation needs by area residents and organizations, thereby facilitating access to federal transportation funding for local transportation projects.

As you may recall from your agency's involvement in HOCTS' previous (2014) Long-Range Transportation Plan (LRTP), HOCTS prepares the regional Long-Range Transportation Plan (LRTP; a 20-year vision of future transportation needs and improvements) and engages in shorter-duration planning activities in support of the goals, objectives, and actions established in the LRTP. An LRTP is of strategic importance because of its role in guiding our shorter-duration planning activities. The current HOCTS LRTP (adopted Dec. 2014) is available at: http://www.ocgov.net/oneida/planning/hocts/lrtp.

In order to maintain federal compliance, LRTPs must be updated on a 5-year cycle. HOCTS is currently in the process of preparing an updated LRTP for the years of 2020-2040. Broad stakeholder and agency engagement is a fundamental element of the process to complete this update.

I am writing to ask for you to review the prior LRTP, focusing on the sections that you feel are most relevant to your agency's interests. After review, please provide a statement that there are no changes or provide information regarding specific issues problems, programs, or projects that your agency has identified or is currently working on, that relate to the transportation system in Oneida and/or Herkimer Counties. A survey was launched to gather input for the LRTP and it is available on the project website: www.hoctslrtp.org. We invite you to take the survey and share it with others in your agency.

Your input at this stage is extremely helpful, please make every effort to respond by August 15, 2019 with your thoughts and comments. Responses should be sent to the attention of our consultant, Transpo Group Project Manager, Scott Le Vine at scott.levine@transpogroup.com. You will be added to the contact list for this study. As a result you will receive notifications when public meetings are scheduled and draft documents are available for review. In addition, all updates will be available on the project website: www.hoctslrtp.org.

Thank you for your time and valuable input for the HOCTS LRTP 2020-2040. If you have any
general questions regarding the study, please contact me at (315) 798-5710 and I would be
happy to speak with you.

Regards,

Dana R. Crisino, AICP



METROPOLITAN PLANNING ORGANIZATION

Boehlert Center at Union Station 321 Main Street, Utica, NY 13501 Phone: 315.798.5710 E-mail: transplan@ocgov.net Director: Dana R. Crisino, AICP

PRESS RELEASE

DATE: September 11, 2019 FOR: Immediate Release

TO: Media

FROM: Dana Crisino, Director

Re: Public Information & Input Meetings for the Long-Range Transportation Plan

The Herkimer-Oneida Counties Transportation Study (HOCTS) announces that a public meeting has been scheduled for the Long-Range Transportation Plan – 2020-2040 for Herkimer and Oneida Counties.

The Long-Range Transportation Plan is a 20-year planning document that identifies transportation needs, regional trends, and planned projects. It provides the framework that guides regional planning, funding, and implementation of transportation projects. Updated every 5 years, the Plan is responsive to the needs of a broad population and addresses the many elements of the transportation system: highways, bridges, public transit, bicyclists, pedestrians, rail, freight, aviation, emerging technology, canals, and trails. The purpose of the meetings is to gather public input on regional transportation concerns, public priorities, system needs, and discuss future funding priorities.

The public information and input meeting is scheduled for:

Tuesday, September 17, 2019
Herkimer County Community College – McLaughlin College Center, Room 282-283
100 Reservoir Rd., Herkimer, NY 13550
5:00 p.m. to 7:00 p.m.

Thursday, September 19, 2019

Mohawk Valley Community College – Rome Campus

Plumley Center, Dining & Community Hall

1101 Floyd Ave., Rome, NY 13441

5:00 p.m. to 7:00 p.m.

Wednesday, September 25, 2019 Bohlert Center at Union Station 321 Main Street, Utica, NY 13501 4:30 p.m. to 6:30 p.m.

The meeting is open house style, you may attend at anytime and for any duration. There will be interactive activities and a brief presentation describing the Long-Range Transportation Plan process, characteristics of the regional transportation system, and travel trends. Please complete the project survey when you attend the meeting or online at https://www.hoctslrtp.org/

For more information contact: The Herkimer-Oneida Counties Transportation Study at transplan@ocgov.net or 315-798-5710.

####



METROPOLITAN PLANNING ORGANIZATION

Boehlert Center at Union Station 321 Main Street, Utica, NY 13501 Phone: 315.798.5710 E-mail: transplan@ocgov.net Director: Dana R. Crisino, AICP

To: All interested parties

From: Dana Crisino, Director, Herkimer-Oneida Counties Transportation Study

Date: November 1, 2019

The Herkimer-Oneida Counties Transportation Study (HOCTS), carries out the federally-mandated transportation planning processes in Herkimer and Oneida Counties. The transportation planning effort is a comprehensive, continuous, and cooperative effort by local, state, and federal agencies for conducting transportation planning activities in the two counties.

The draft LRTP 2020 – 2040 "Going Places" has been developed in accordance with the FAST Act and all appropriate US Department of Transportation – Federal Highway Administration (FHWA) and Federal Transit Administration (FTA) legislation. An LRTP is a 20-year planning document. It is updated every five years and identifies for the transportation network, regional trends, goals, needs, and funding. It provides the framework that guides regional planning, federal funding, and implementation of transportation programs and projects in Oneida and Herkimer Counties.

The draft LRTP 2020 – 2040 is available for review at www.hoctslrtp.org/ from November 1 through December 1. Please take a moment to review and provide comments pertinent to your agency. Comments may be submitted by fax, hard-copy (mail or in-person delivery), by email, or through the comment box on the project website. Be advised all comments must be clearly legible and include the agencies name and address. If submitting via hard-copy, please address all comments to:

LRTP 2020 – 2040 Herkimer-Oneida Counties Transportation Study Oneida County Department of Planning Boehlert Center at Union Station 321 Main Street Utica, NY, 13501

In conjunction with the public review period, a public hearing will be held on November 18th, 2019 from 4:30 to 5:30 pm. The public hearing will be at the Oneida County Department of Planning Conference Room, Boehlert Center at Union Station, 321 Main Street, 3rd Floor, Utica, NY 13501. The HOCTS Governmental Policy and Liaison Committee will meet on December 17, 2019 at 9:30 am at Herkimer College, Robert McLaughlin College Center, Room 282, to review the draft LRTP for consideration of adoption.

Thank you for your review and input on the HOCTS LRTP 2020-2040. If you have any general questions regarding the project, please contact me at (315) 798-5710.

HERKIMER-ONEIDA COUNTIES TRANSPORTATION STUDY NOTICE OF PUBLIC REVIEW PERIOD and PUBLIC HEARING for the LONG RANGE TRANSPORTATION PLAN (LRTP) 2020 – 2040

NOTICE is hereby given that the Herkimer-Oneida Counties Transportation Study (HOCTS) has developed the draft LRTP for Herkimer and Oneida Counties and the Utica Urbanized Area. The draft LRTP 2020 – 2040 "Going Places" has been developed in accordance with the FAST Act and all appropriate US Department of Transportation – Federal Highway Administration (FHWA) and Federal Transit Administration (FTA) legislation. An LRTP is a 20-year planning document. It is updated every five years and identifies transportation regional trends, goals, needs, and funding. It provides the framework that guides regional planning, federal funding and implementation of transportation projects in Oneida and Herkimer Counties.

A thirty (30) day review and comment period has been established, beginning on Friday, November 1, 2019. The public is welcomed and encouraged to review and comment, on the draft LRTP 2020 – 2040. The document will be available for review at the HOCTS Office, Boehlert Center at Union Station, 321 Main Street, 3rd Floor, Utica, NY 13501. Additional copies of the draft LRTP 2020 - 2040 document, will be available for review at Utica Public Library, 202 Genesee St., Utica, N.Y.; Jervis Library, 613 N. Washington St., Rome, N.Y.; and Frank J. Basloe Library of Herkimer, 245 N. Main St., Herkimer, N.Y. The entire draft document is also available via www.hoctslrtp.org

Written comments on the draft LRTP 2020 - 2040 will be accepted from interested parties within the period prescribed above for public comment. Comments may be submitted by fax, hard-copy (mail or in-person delivery), by e-mail, or through the comment box on the project website. Be advised all comments must be clearly legible and include the person's name and address, regardless of the method used for transmission. Please submit all comments to:

LRTP 2020-2040 Herkimer-Oneida Counties Transportation Study Oneida County Department of Planning Boehlert Center at Union Station 321 Main Street Utica, NY, 13501

<u>transplan@ocgov.net</u> 315-798-5852 (fax)

In conjunction with the public review period, a public hearing will be held on November 18th, 2019 from 4:30 to 5:30 pm. The public hearing in the Oneida County Department of Planning Conference Room, Boehlert Center at Union Station, 321 Main Street, 3rd Floor, Utica, NY 13501. For accessibility accommodations, please contact HOCTS at 315-798-5710 or at transplan@ocgov.net, one week prior to the public hearing.

###

Written public comment

One written public comment was received during this Public Review period:

Overall this plan looks like one that will help the MPO area and has a strong long-range focus. As it is implemented, please let us know if we can help with any training and technical assistance related to the highway system in the region. Thanks again for letting us review the plan.



METROPOLITAN PLANNING ORGANIZATION

Boehlert Center at Union Station 321 Main Street, Utica, NY 13501 Phone: 315.798.5710 E-mail: transplan@ocgov.net Director: Dana R. Crisino, AICP

Long Range Transportation Plan (LRTP) 2020 – 2040 "GOING PLACES"

Public Hearing

Monday, Novemeber 18, 2019

Boehlert Center at Union Station

321 Main St, Utica, New York

Oneida County Department of Planning Third Floor Conference Room

Doors opened at 4:30 PM.

Presentation given of the LRTP 2020 – 2040 Going Places at 4:44 PM. Public hearing officially opened at the end of the presentation at 5:36 PM. Public comment record follows below:

John Piseck, Executive Director, Herkimer County Industrial Development Agency: I'd like to thank you for putting this on today and the excellent work yourself and your staff and the committees have done to put this report together. You mentioned that you're looking at removing pictures, please don't remove the General Herkimer picture with the scarf on, I want that in the minutes, too please, I think the long range plan and the objectives are excellent. If we plan more like this as a region we would be far better off I understand the opening of these titles to do other things, we just received many comments about a railroad spur and we would like to continue to push that project along. I'm very excited to see also about the electric charging stations and vehicles and whatever, we are very interested in doing it on the canal. I'm also excited to see that you put in there about the 5s expansion because as you know we do have projects that are looking along that corridor. Once again, I just appreciate all the time that you and your staff did on this and I thank you again and thank you for including us in tonight.

Mark Donovan, President, Boilermaker Association: When you are talking about the chance that the Plan goes back and reopens the 30 days, who determines what causes a Plan to go back out for public review. Is this anybody that comes up with a comment? Or is that the someone on the committee?

<u>Dana Crisino, Director, HOCTS</u>: What would trigger it to be reopened? It would be more that after review of the comments that we have received the federal-, the

comments we receive we share with the Federal Highway Administration, because federal highways is ultimately the approving authority for this document. We share it with them, so if they felt that anything-, if they felt anything that they received in there during the public comment period met the substantial or significant category they would inform us, that this is too much of a change, you need to take the document, rework it, and take it back to the public.

MD: And that's before you go to the committee? So that's between the first and the seventeenth?

DC: Yep, so that's why there's such a gap between-, there is-, it's a long and not a long time at the same time, our federal highway rep like I said has been involved in Tech Committee meetings from the start, they have already given comments so generally they're okay with this process. That's the policy that we submit everything so that's why we receive everything in writing too, our public policy, the public participation plan we have requires name and location for everyone that comments because of that-, and it requires that we have everything in written comment so we can just scan it all or make it a big file and send it to them. They should have determination whether or not we met that criteria.

JP: The Policy Committee makeup should be changed to reflect the connections between economic development and transportation, to represent all these linked conversations. So do you sit on the GP&L?

DC: No, so the GP&L Committee membership is actually set by the state enabling legislation which MPO's are designated by the Governor originally and its written in federal highway law about that-, to change our policy committee makeup, which right now is 21 members of elected officials in both counties, we have to take a proposal to the policy committee, if they so choose to agree to it, then it needs to be taken to the legislative bodies of each county for the counties to approve it, and it also has to be transmitted up to New York State DOT main office, as a change to the structure of the MPO operations of the policy committee, so it's not that you can't do it, and as you mentioned is absolutely understood, regarding the makeup, it is internally being discussed but we do have quite a process to go through to be able to make changes to our policy committee so it has been a number of years since we've changed the voting makeup-

JP: It's just weird, our commissioner of social services is on it.

DC: It's mayors, supervisors, county legislators, commissioners from both counties, chairs of social services.

<u>Kelly Blazosky, President, Oneida County Tourism</u>: I guess social services makes sense, you're making sure the underserved population-

JP: I'll introduce you to our commissioner of social services, he's so overwhelmed now he doesn't have time to meet, but I will introduce you.

DC: Right, so, we have a seat, the thruway authority has a voting seat on it, the DOT has a voting seat on it as well, so, the social services likely came out of the link to transit services, transit used to be with social services many times, or office for the aging, so, granted, the MPO came into existence in 1963, so, it's had a few iterations, the membership of the committees have not changed since the 90's, 80's/90's we saw?

<u>Alexander Turner, Planning Specialist, HOCTS</u>: Yeah, unions used to be in the voting membership.

DC: The committee of twenty one is down from a committee of about 35, what we started with.

KB: I guess I can make a comment if you are going to take it down. Just thank you to you and your team for really comprehensive work because I do serve on several other committees and we are moving forward at the county level and things like that so I am really glad to see the inclusion in this overall in the plan you put together. You put things like the trail connections being identified as a need, so those are all important things, so I'm glad to see that the local level discussions are making their way into the larger twenty year plan. So thank you for that.

<u>Samantha Morrone, public, representing self</u>: I just have a general question, I'm just curious how much power you have other public transportation such as buses or Amtrak in general, it looks like only 1% of the population uses the bus for getting to work so?

DC: Right, so that is true, it's about 1%, thereabouts, we have no control over Amtrak. They pretty much have a station here but they don't interact, if that's the polite way to put it. It's four trains east, west, it is, just to clarify, the tracks that Amtrak run on are CSX freight lines, the freight lines have ownership, Amtrak leases, so freighters take priority for shipments, which is part of the reason we see delays because its whether or not the freights are on time, that's what sets the Amtrak schedule, is that freights take priority through the area, its unfortunately not like what you see in the Hudson valley, from Albany down to New York City, Amtrak owns some of their own lines which is why they can run them more frequently and time their schedules because they aren't held hostage by CSX and the freighters. So that is our issue, but that rail is an animal we have no control over unfortunately. The other piece of that for the transit system, yes, Oneida County does have Oneida County Rural Transit, which Oneida County is the system administrator, the System Wide Analysis for Transit Based Transportation Connections, is looking at the ground up at overhauling the urban and rural system, which the urban is Centro is the operator and they're designated recipient as a transit authority for Oneida County. However, Oneida County is still involved with having to provide a local share of payment for the service and the capital projects come through either here with the MPO, or with the county board through discussion, so, slightly less control over the urban versus the rural, however Oneida County has control over both systems, the study is looking at the ground up for what needs and gaps our system is leaving out there. How many people it doesn't serve, we phrased it that way purposely, because right now, it's not serving people very well or at all, and how are we going to basically develop an output to put it back together or develop a new system that actually works. And maybe that system isn't traditional transit as we know it, maybe it's a lot of this incorporation of this getting your Ubers and Lyfts connected with your bus companies so you can get people from rural stops into central locations into the city, the bike racks on buses, that's where we have authority to push to say okay, you got to put on a bike rack so you can put your bike on in New Hartford and get off by the trail in Marcy and ride the trail in Marcy and not have an issue getting the colleges connected so they're on the public buses so we don't have the colleges paying independently to operators for bus service because they can't move their kids around because the schedules don't work. That's all of what the study covers. So absolutely Oneida County and Herkimer County at times gets a very large public subsidy for transit services, but the return on investment is horrible. The ROI is horrible for the transit system. At the end of the day, myself,

my staff, and everybody, we are public servants so our job is to get back to the basics of why this isn't working. We are very well aware our system doesn't work so that's going to be kicked off in the spring, its in-house, but starting January 1, its going to be the bigger picture study that we are going to be pushing out to the public and getting input and trying to find those people who aren't being served. Like why aren't we connecting our tourism spots with transit. We talked about Sylvan Beach, you should be able to take a bus from Utica or Rome to get to Sylvan Beach in the summer, even for employment for summer jobs or for recreational, people have talked about Turning Stone, from downtown, if you're staying here there's no reason you can't take a bus to Turning Stone. And we see so many times our private entities having to pay for transit service because they have better luck.

JP: You know, in the summer we send kids to Old Forge on buses for work.

DC: Yes, and Old Forge is so desperate for kids, they actually have Lewis County sending over a couple of buses up, and we did run a seasonal transit service up there just to support the tourism population for a few days a week that ran for four years and did pretty well. But I will say transit service in Oneida County will look completely different within two years or less.

JP: And you think Centro will look different?

DC: Yes, they are a part of our study.

JP: They cry poverty every time we talk to them though.

DC: Everybody does, which is also where can say, well, that's why we need to work together and talk together and actually look at maybe your bus isn't the best answer or maybe if your routes actually took people where they needed to go and when they needed to go ridership would go up.

JP: We had to switch, we met with Rick Lee several times to get them to go to the Tractor, to go to the park, he wouldn't do it, wouldn't do it. Finally we got a Birnie Bus and that was like an act of Congress too to get a hold of them. Finally, but now they run through the park and it really does help us out.

KB: Birnie also does local routes, from Utica to Turning Stone too. We show people that, but you have to wait around until it comes.

JP: There's a good schedule at least in Herkimer from Birnie that works out well for us.

DC: It's like the Herkimer County Office for the Aging has gotten a grant from the Community Foundation to do rural senior transport because there isn't a bus service. But seniors need to get to programs so they've gotten a little grant but that's not going to keep funding it. Other things, I've seen medical offices in New Hartford you've got elderly people up in the North Country, north of Boonville, and Camden, and Remsen, or past Sauquoit or Paris in the Route 20 corridor, but we can't tell them there's a transit service, they have to find an agency that's going to help them get a ride there.

JP: And not to mention helping to get the youth to work. We've met with the ARC with bus services in Herkimer County. Can they get on the same bus? It's the liability and it's unbelievable.

DC: There are a lot of rules combining agency busing and public transit. You do have a lot of rules and a lot of times the agency might have clientele with special needs that require them to have closed routing. But sometimes it is as simple as talking, just talking, with the neighbor, oh hey we have three shifts a day, okay we can get the timing but, I know first-hand that Centro doesn't run to the Sangertown Mall late enough, I've sat through the public hearings years ago, and the person couldn't take a management position because he needed to close the store at 9:30 pm but the bus stopped running at 9 pm to the mall and so the person said well I could better myself, I could take a management position, but I can't close, but if I do take a job and I can't close, I have to use a taxi to get back, and he said he did the math and the person said it was more lucrative to just stay in the lower level sales associate position then to move up to management because ultimately he would have made minimally more after paying for transportation beyond the bus.

JP: And Uber and Lyft aren't that big yet here either.

DC: Correct, and they could be. And that's one of the things that could be an incentive that if it works more to be a bundled contract that they know they will guarantee x number of dollars that the bus drops off people here at 5 o'clock. So there's going to be ten people that get off here and maybe five of them walk to work but maybe the other five need a ride. But the people don't need to pay for it because it's already paid for with public transit funds to contract to the Lyft drivers to have 25 rides a month. So that person never feels the cost. That's what they call first mile, last mile. They don't feel- you don't put that cost onto the person. There can be agreements and contracts with the Lyft and the bus company. And that, in this area, seems like it would be an area that could benefit from that kind of thinking that you don't pass it on to the public anymore, Okay you just make a year contracts with a driver to get people from here to here to here. And other things like years ago when I was in college, my college ID was my bus pass that was so easy, there's no reason we shouldn't have that here. But that helps subsidize because then the colleges are paying into the system so there's quaranteed ridership. In public transit you get subsidies based on ridership and mileage. So to have guaranteed ridership-, to have it already contracted, we are going to pay for 20,000 students at a lump sum that goes to sustaining your public transit system. Because you're not relying on just having ridership, and trips generated, and you are making it easier for the students to get around so I think when you quantify all of the colleges, there's actually like seven colleges, even down to Hamilton and Colgate.

KB: Amtrak is the staple of this conversation because the state does, have to supplement the activity here that happens here in New York State, it affects the conversation.

SM: Yeah I just hear all these talks about the train stations in Amsterdam and now in Herkimer and so I'm just wondering if people are actually going to be using the trains to get around if there's no trains coming by.

DC: Yeah I mean Amtrak's ridership is-, last time I looked at it I believe averages about 75,000 to 80,000 riders a year from the station out of Utica. If you relate it to the population for the two counties is about 300,000 people it's actually not so bad. And given that a lot of people don't prefer to travel by rail. It's not a preferred mode in the Northeast I will say. More so the Northeast rural. American's don't travel by rail as much as they will drive to Syracuse to hop on a

plane to go to New York City instead of taking a train. And that's the reality that a 40 minute flight plus the 45 minute drive to Syracuse they still feel it's a better advantage then taking the four hour train down to New York Penn Station.

MD: I think the bigger challenge you've got here is that it's may not be the number of trains coming through it's the on-time maximum aspect. In Albany, you have them going back and forth, it's on time. You're not waiting for the Lake Erie, it's stuck in Cleveland, you're screwed, your whole day is shot if that thing is not coming.

KB: And the push for our side on tourism is to incorporate bikes on trains. So that's been the big message, the whole Empire State Trail, that topic and everything. And then, international travelers, who put a bike on a train and visit our region and bike all over, but they're not doing it. You have to call ahead and book it, and you have to make sure you're on the right train that has like the one outfitted car. Or you have to have a foldable bike and check it as luggage. It's totally non user friendly.

DC: We actually did-, Dan Suraci of Complete Streets, the national subject matter expert, he came up by train from New York City, doesn't own a car. We were in Rome, he got off at the Rome Station, biked up to the MVCC Rome Campus on Floyd Ave and Griffiss Tech Park. He hung out there, biked to his hotel, back to the station, folded his bike up, and went back to New York City. It's doable but you have to be dedicated to do it.

KB: And Amtrak doesn't make it friendly, it's not easy.

MD: They've come a long way, they've gotten a lot better. They still don't know if the train's on time.

Asking for any additional comments from the public, and hearing none, the public hearing was closed at 5:56 PM.

Everyone was thanked for attending and the meeting was concluded at 5:58 PM.

Summary of responses to HOCTS survey for 2020-2040 Long-Range Transportation Plan

Prepared for: Herkimer-Oneida Counties Transportation Study (transportation Study (transportation Study (<a href="mailto

Prepared by: Transpo Group
Date: October 2019

1. Introduction

HOCTS routinely surveys members of the public as part of the Public Outreach aspect of Long-Range Transportation Plan (LRTP) update processes.

This memo documents the results of the 2019 edition of HOCTS' survey, which was undertaken in support of the region's *Going Places* 2020-2040 Long-Range Transportation Plan.

Section 2 describes the survey approach.

Section 3 presents quantitative results for each survey question, for the current (2019) and previous (2014) edition.

Sections 4a and 4b compile the open-ended responses submitted. Section 4a contains responses to the general prompt for open-ended comments. Section 4b contains responses to the specific question of why respondents drive to work rather than use alternative methods of travel. Portions of open-ended responses that contain potentially personally identifiable data (PII) are redacted.

2. Methodology

In 2019, the LRTP's survey questionnaire was updated from the questionnaire used in HOCTS' 2014 LRTP update, for general comparability with past editions.

Innovations added in the 2019 survey were:

- The online survey questionnaire was available in English as previously, and also translated into
 the five most commonly spoken languages among the region's Low English Proficiency (LEP)
 population (Arabic, Russian, Serbo-Croatian, Spanish, and Vietnamese). For speakers of
 languages other than these five, a note was available on the survey questionnaire to click to
 receive information describing how to request the questionnaire in their preferred language.
- Questions were added about interest in bike sharing, inter-city bus services, and autonomous vehicles.

The survey was made available both via an online questionnaire on the project website and in hard copy at all public outreach events. Details of public outreach events can be found in HOCTS' 2020-2040 LRTP.

A total of 244 responses were received to this survey. In 2014, 362 responses were received.



Figure 1 Home page of <u>www.hoctslrtp.orq</u> website, which hosted the LRTP survey questionnaire

For questions that were comparable with prior editions of the HOCTS survey, patterns of responses in 2019 were compared with historical responses from 2014. The overall agreement between the two set of responses was high, with all questions having a correlation (Pearson's r) of greater than 0.80 (1.0 would be a perfect correlation). This suggests that there were not large shifts in public priorities in the HOCTS region in the past 5 years.

3. Results

Q1 (correlation 2014-2019 = 0.91)

1. Overall, how would you rate the transportation systems in Herkimer and Oneida Counties? (% Good or Very Good)

	2014	2019
Highways	54.7%	63%
Canal	36.5%	60%
Bridges	35.4%	43%
Bicycle Paths	40.6%	41%
Rail	30.3%	38%
Transit	19.9%	25%
Air	19.3%	25%
Sidewalks	16.9%	19%

Page 2 of 14

Q2 (correlation 2014-2019 = 0.93)

2. How important is it to make improvements to these facilities?

	2014	2019
Sidewalks	89.8%	97%
Bridges	95.1%	96%
Transit	79.3%	95%
Highways	93.9%	94%
Rail	76.8%	88%
Bicycle Paths	74.1%	80%
Air	62.2%	77%
Canal	53.3%	71%

Q3 (correlation 2014-2019 = 0.91)

3. How important is it to address these characteristics of the regional transportation system?

	2014	2019
Pavement condition	95.8%	99%
Pedestrian Safety	95.6%	98%
Access to Businesses	93.4%	96%
High Accident Locations	93.9%	95%
Impact on Surrounding Properties	90.3%	92%
Appearance of the Roads/Scenery	86.2%	92%
Integration of New, Large-Scale Development	85.2%	91%
Bicycle Lanes	78.2%	85%
Travel time Between Destinations	75.9%	83%
Traffic Congestion	78.4%	75%

Q4 (correlation 2014-2019 = 0.903)

4. How important are the following public transit factors?

	2014	2019
Safety at Bus Stops	82.6%	97%
Accessibility for the Elderly	82.3%	97%
Accessibility for the Disabled	82.1%	97%
Safety on Buses	82.0%	97%
Connections to Other Modes of Transportation	79.8%	97%
Evening and Weekend Service	77.6%	97%
On-Time Buses	74.3%	97%
Fare Cost	73.2%	96%
Length of Trip (Time)	74.1%	95%
Direct Route/No Transfers	69.9%	95%
Rural Service	75.1%	94%
Length of Trip (Distance)	71.9%	93%
Bicycle Racks on Buses	52.8%	74%

Q5 (correlation 2014-2019 = 0.83)

5. How important are the following factors related to passenger rail service?

	2014	2019
Service Reliability	84.6%	98%
Security and Safety at Stations	87.1%	97%
Frequency of Service	77.6%	97%
Connections to Other		
Transportation Services	75.7%	95%
Renovating and Improving Train		
Stations	58.7%	91%
Improved Parking at Train		
Stations	60.2%	85%
High-Speed Rail Service	63.6%	82%

Page 4 of 14

Q6 (new question in 2019)

6. How important are the following factors related to inter-city bus service?

	2014	2019
Service reliability	N/A	97%
Frequency of service	N/A	97%
Security and Safety at Stations	N/A	96%
Connections to Other		
Transportation Services	N/A	95%
Renovating and Improving inter-		
city bus stations	N/A	91%
Improved Parking at inter-city		
bus stations	N/A	79%
High Speed intercity bus service	N/A	74%

Q7 (correlation 2014-2019 = 0.95)

7. How important are the following factors related to rail freight service?

	2014	2019
Improving access to local industrial facilities	73.5%	84%
Upgrading tracks to expand freight capacity	75.9%	83%
Expanding local freight yard capacity	65.8%	75%

Q8 (correlation 2014-2019 = 0.96)

8. How important are the following factors relating to pedestrians?

	2014	2019
Reducing conflicts with motor vehicles	85.7%	82%
Keeping sidewalks clear	86.4%	80%
Having connected sidewalk systems	82.5%	77%
Connecting neighborhoods to shopping areas	74.1%	65%
Pedestrian education	76.1%	63%
Motorist education	69.2%	61%

Q9 (correlation 2014-2019 = 0.81)

9. How important are the following factors relating to bicyclists?

	2014	2019
Road maintenance	76.5%	98%
Reducing crashes with automobiles	81.5%	96%
Motorist/bicyclist education	66.0%	96%
Bike route signage	62.7%	93%
Multi-use trails/bike paths	69.3%	90%
Providing on-road bike lanes	60.8%	88%
Providing bike parking/bike racks	53.4%	88%
Access to transit (bike racks on buses)	51.3%	77%
Providing bikesharing options	N/A	70%

Page 6 of 14

Q10 (correlation 2014-2019 = 0.93)

10. How important are the following factors related to passenger aviation service?

	2014	2019
Availability of low fares	85.1%	95%
Access to major airlines	84.0%	92%
Choice of flight times	82.8%	92%
Travel distance to airport	80.9%	90%

Q11 (correlation 2014-2019 = 0.98)

11. How important are these uses of the NYS Canal System?

	2014	2019
Flood control	82.0%	97%
Tourism	72.2%	93%
Canalway Trail	61.4%	89%
Recreational boating	54.4%	85%
Freight/shipping	46.2%	77%

Q12 (correlation 2014-2019 = 0.95)

12. How important is it to spend transportation funds on:

	2014	2019
Bridges	88.7%	98%
Local roads	87.4%	98%
Roads with the most crashes	85.6%	98%
Roads with the most traffic	89.1%	97%
Major highways	81.9%	96%
Promoting regional economic	74.4%	94%
development		
Pedestrian facilities/sidewalks	69.8%	94%
Transit	63.7%	94%
Passenger rail facilities	58.9%	86%
Bicycle facilities/bike lanes	47.7%	78%
Airports	47.0%	77%
Freight rail facilities	50.7%	75%
Canal facilities	38.6%	70%

Page 7 of 14

Q13 (correlation 2014-2019 = 1.0)

13. If feasible, would you take a mode of transportation to work other than a personal automobile?

	2014	2019
Yes	65.0%	72%
No	31.2%	28%

Q13A (correlation 2014-2019 = 0.93)

13A. [If Yes to Q13] What other mode of transportation would you likely utilize:

	2014	2019
Transit	47.8%	45%
Walking	40.9%	29%
Bicycle	34.0%	28%
Carpool	38.4%	22%
Rail	34.0%	20%
Car share	25.1%	15%
Bike share	14.1%	5%

Q13B (correlation 2014-2019 = 0.97)

13B. What reasons make the automobile your transportation choice (Choose Three)?

	2014	2019
Convenience	62.3%	22%
Ability to get to destination	55.7%	16%
Rural location	35.6%	13%
Travel time	44.2%	11%
Other	N/A	6%
Unfamiliarity with other modes	18.2%	4%
Lower cost	21%	3%
Age	19.9%	3%
Suburban location	19.1%	2%
Urban location	11.3%	1%
Disability	6.4%	0%

Q14 (new question)

14. Would you consider purchasing or riding in an Autonomous Car?

	2014	2019
Definitely/Probably	N/A	22%

Page 8 of 14

4a. Open-ended Responses (generic)

Consideration of light rail service between Utica and Rome, particularly the Griffiss Business & **Technology Park**

we need to set priorities for services of essentials as opposed to wants. Work first, safety also and recreation last. Bicycle as transportation in this northern climate is seasonal and not worthy of large expenditures. Multi use trails to separate pedestrian and cycle use is more ideal. minimize conflicts.

Too many variables to make this feasible.

I feel to feasible and safe autonomous travel needs to be connected to a network to monitor oncoming vehicles. The area I reside in has no availability to consistant high speed network or cell signal.

The issues that I selected as less important (like traffic congestion, air travel) are issue that are important. I just don't think they occur in our region.

Please improve public transportation and make the city less reliant on cars and parking lots. In the meantime please fix potholes! It wreaks havoc on our cars and creates expensive repairs.

This is incredibly important and I'm very excited to see the survey

1. An autonomous car would be great for my mother who's visually impaired. 2. Please fix the Rome train station!

straight up we just need better, more effective and comprehensive public transport to major hubs that is easily accessible

I believe it is very important to draw in people w leisure activities such as bike trails, kayaking access, and also ny city trips such as good safe train access etc.

I live too far from work to bike or walk; I'd need a shower at work. In addition, weather is too uncertain for me to walk or bike the six miles. I could walk and then have to walk home in a thunderstorm. Perhaps snowmobiling would be an option for some people who live in Lee and work in places accessible by snowmobile trail.

Until proven 100% safe I will not ride in an autonomous car.

I am a life long county resident and the streets of Utica are a mess - I will not dive my personal vehicle for more time than is necessary due to he conditions of the roads

SOME OF THESE QUESTIONS ARE PRETTY OBVIOUS.

There should be additional investment in fast electric charging stations, in addition to incentivizing businesses to install them. If more were available, I and many others would purchase electric cars. Bicycle lanes, along with diver and bicyclist education would encourage fitness and reduce traffic modestly. I stopped using my bicycle years ago due to dangerous roads and aggressive/ignorant motorists.

I'm an avid cyclist and would really like to see an improvement in the cycling conditions in the area. There are many places, even on designated bike routes and trails, where the pavement and/or traffic conditions are very hazardous for cyclists. I spend a lot of time cycling for recreation (50 to 100 miles

Page 9 of 14

per week or more during the season) and am able to manage the conditions that I encounter for the most part, but I feel that less experienced riders might hesitate to ride on many of the area roads due to safety issues. I also find that many drivers don't know the basics of cyclists' rights on the road and simply don't know how to share the road with cyclists. I think that if there was better cycling infrastructure here, it would be great for the economy. I know that personally, when I travel, cycling opportunities/attractions are the first thing that I look for in a vacation spot. Thank you.

It is important that pedestrian crossing signs be put at crosswalks at busy areas such as bus hubs. I work near one and even the busses don't typically stop for crossing pedestrians. Also, law enforcement should watch for and ticket drivers who do not yield to pedestrians in crosswalks.

The questions depend on so many variables. Noted for me in Vernon, NY: Sidewalks were recently replaced in many areas of Vernon. Do not need to worry about trips and falls walking to stores. The village does a good job of keeping the sidewalks clean in the winter. Bicycling, though good exercise, will only help get you places around the village. Distances are too far between towns. Use to be a trolley between Utica and Syracuse that would drop you off at each village on the line. It would have been so nice if that still existed, but the tracks and land is mostly gone. There is no bus service between Vernon and other villages/Utica/Syracuse. Use to be there in the 50's to the 70's. Still it only went once or twice a day. To use it, I would need it at least several times a day. For use to work, I would need it on-time. Roads in the area are good to poor. Bridges are terrible. I do think someone should look at the Thruway Bridge over Rt. 69/Oriskany Road. The metal brackets between the beams and cement pillars are severely rusted and wood blocks have been added between the beams. That's a major road. Minor country bridges are either closed off or falling down (like the one recently over the canal). New bridges get potholes two years after being built. If the canal was used for industry transport, it would be great. In reality, for pleasure boats while roads/bridges need help, not the strongest case for use.

There should be more yield signs at cross walks like on Elisabeth St in Utica where the bus hub is because nobody lets yo cross the street even when you use the cross walks and there should be police there to actually ticket people.

I like driving

i would be afraid to fully rely on the car

You need to include internet as a utility. When McDonald wants you to fill out an application online, internet access is no longer a luxury but a necessity. Internet access should be treated like electricity or water access.

I am very concerned with safety at the train and bus station in Utica. I d not believe they have an Active Shooter Policy nor an adequately rehearsed evacuation plan for employees and visitors. The uptick in bridgework is very satisfying.

In order to be successful with regional economic development, and in order to continue the progress in downtown UTICA it is imperative that HOCTS and NYSDOT shit their funding priority to connecting existing hike/bike trails and to build new trails. Also, 840 should be extended a new Thruway exit/entrance.

Page 10 of 14

My name is XXXXXXXXXXXXXXX, and I live in Rome, NY. While I am a XXXXXXXXXXXXXXXXX with a background in XXXXXXXXXXXXXXXX, I have studied suburban sprawl and traffic as well. I assisted the XXXXXXXXXXXXX with its XXXXXXXXXXXXXXXX Plan, focusing on improvements to non-vehicular travel from XXXXXXXXXXXXXXXX. The quality of roads in Rome is good. The problem that the city is facing is too much parking and roads. Our officials not only don't recognize this, but they take actions which directly contradict their promises of making Rome a people-friendly city (i.e. serving pedestrians and cyclists over cars). In a commissioned report focused on the downtown area of Rome, the city found that there were too many parking spaces that went unused. For example, Freedom Plaza saw a peak utilization of only 20%. That means that at a minimum, 80% of these spots are never used. The study found similar results for nearby lots. And yet we are using NYS tax-payer dollars to build a brand new parking lot where the parking garage is being torn down. Why are we squandering money on something that doesn't increase the revenue or business vitality of or municipality? Roads and parking don't generate money - people and businesses do. Community is best when people are out of their cars, interacting face-to-face. Next weekend I will be going to the XXXXXXXXXXXXXXX. The street is shut down for vendors, and turn-out is great! It's no coincidence that this is a popular event, and it goes to show that we can shut down roads and be better off, both for bringing community together and serving small business. Try to imagine this XXXXXXXXXXXXXXXX as a series of drive-thru windows, and it loses all value. This county is in a unique position to get results on meaningful transpotation action: our population is skewed toward people of older age, and is struggling to attract young people. People-first (as opposed to car-first) development strikes two birds with one stone. First, as individuals age they risk losing their ability to drive, leaving them at increased risk for depression and loneliness because our entire "public" space was designed to serve the private automobile. Second, younger people are increasingly not obtaining their driver license [1]. Whatever the reasons behind this, it's clear that choosing to develop around people instead of cars will serve both cohorts instead of having to come up with two plans. I think that Oneida County and its municipalities have amazing opportunity to pursue a different strategy. What we've been trying for the past half-century of building more lanes, more roads, more parking lots, getting more cars on the streets, and ignoring actual public space has not worked. It has left our environment in shambles, resulted in stagnant growth, left us straddled with infrastructure debt that cannot be paid for, and tears at the seams of personal, civil interaction. If we choose a different path, we can make this county completely different from the others and provide a unique selling point to: (1) people who want to drive less and experience the public realm in person, (2) people who cannot drive, either because they are too young, too old, disabled, etc., (3) families who want to raise their kids without worry of death by automobile, (4) people who want to spend less on cars When everyone in this country is doing the same and not getting good results, we can do something different and spur economic, social, and environmental growth. When the government decides to "invest" in roads, it's really increasing the cost of living for its people. Roads cost money upfront, but must also be repayed, have potholes filled and snow cleared. It forces individuals to purchase expensive cars, buy gas, oil, insurance, repairs and maintenance, and so much more. In just five years, the average price of a new vehicle increased by \$10,000 from \$27k to \$37k [2] Our citizens are already pushed to the brink with high property taxes and low incomes. Let's do something different: let's develop this area to serve people over cars, and in doing so lower the cost of living, which will in turn attract new residents and promote growth. So after all these ideas loosely strung together as an argument for a radically different approach to transportation policy in this county, I'd like to conclude with a few action items to help solidify my thoughts. These are the things I'd like this county to act on within the next year: (1) Adopt a

Page 11 of 14

https://www.theatlantic.com/technology/archive/2016/01/the-decline-of-the-drivers-license/425169/ [2] https://www.nbcnews.com/business/business-news/more-7-million-americans-are-seriously-behind-their-car-payments-n971016 [3] https://romesentinel.com/stories/pedestrian-succumbs-to-injuries-from-accident,71882 [4] https://twitter.com/hashtag/crashnotaccident?src=hash [5] https://www.bikenwa.org/news/2017/4/17/crashnotaccident [6] https://www.fmcsa.dot.gov/newsroom/crash-not-accident

While doing this survey, I couldn't help wondering what purpose this could possibly have. Will the results be effectual?

Need assurance on the reliability of the system.

I probably could not afford an autonomous car

Public transit needs to be updated. The routes are very limited. For example Rome Centro route 2 has no stops going east on Erie blvd after the Walmart stops. There are dozens of businesses that we have no access to because there are no stops. In fact just to go to the spectrum office on Erie blvd you have to get off at the big lots stop and Jay walk across Erie blvd which is a very busy street! People could get hurt when all that needs to be done is a stop added there on the street.

We don't want self driving shared automobiles. Stop trying to force them onto us.

The sidewalks are terrible in Rome, especially in the winter. I've seen people in motorized scooters really struggle with snow covered as icy sidewalks

As the roads in CNY need to be repaired often because of weather we should use those opportunities to make repair as eco-friendly as possible

HORSE DRAWN VEHICLES SHOULD BE REQUIRED TO THE SAME STANDARDS OF AUTOS. SPECIFICALLY, SIGNAGE AND LIGHTS SHOULD BE REQUIRED, ENVIRONMENTAL POLLUTION (HORSE POOP) SHOULD BE CONTAINED TO MAKE ROADS SAFER FOR CARS, AND BIKES. POOP IS DANGEROUS TO DRIVE OVER FOR BIKES (SO I HAVE BEEN TOLD) WHICH CAN LEAD TO LOSS OF CONTROL. THE WHEELS OF THE BUGGY ALSO GROOVES THE SECONDARY ROADS, WHICH EFFECTS THE TRACKING OF THE BIKE WHEELS. THE SLOW SPEEDS AND DARK COLORED BUGGIES MAKES IT HARD TO SEE AND UNSAFE FOR CARS. I HAVE

BEEN IN NEARLY THREE ACCIDENTS WITH HORSE DRAWN BUGGIES. TRAVEL ON RT12 NORTH AT 5MPH OR LESS, IS UNSAFE FOR BOTH CARS AND BUGGIES. NO LAW ENFORCEMENT OFFICERS SEEM TO WANT ADDRESS THIS GROWING PROBLEM. NOTE, IF A PEDESTRIAN IS WALKING ON RT 12 THEY WILL BE CONFRONTED BY THE STATE POLICE . PENNSYLVANIA HAS ADDRESSED THE PROBLEMS, YOU NEED TO LOOK INTO THIS BEFORE MORE ACCIDENTS OCCUR IN OUR COUNTIES.

If we as a community and county what development and growth, we have to address the poor and almost nonexistent regional transportation in and between Utica, Rome and Syracuse. If we don't provide a service for those whom do not own, or want to own a vehicle we are dramatically limiting our demographic!

Rural public transportation is nonexistent, but is necessary, especially for those without automobiles. Some people in rural communities cannot drive, and must beg for rides from family and friends. This is particularly difficult for low-income families, elderly rural residents, and those with car problems. Many low-income families live in rural areas because it is cheaper, but if there is no public transportation available, they often cannot work, and end up on public assistance. The cost of public transportation is likely less than paying people not to work. There are jobs in rural areas, too: farming, especially, but other small businesses need workers, and may be able to attract employees with access to public transportation. We think of cities when we think of pubic transportation, but rural communities are disproportionately affected negatively by the lack of access to transportation if they don't have a car.

4b. Open-ended Responses (to question asking why respondents choose to drive to work)

I travel throughout various counties and have frequent stops

my job requires a personal vehicle for visits

Need to travel to multiple locations throughout the county for work assignments. I have used public transit almost exclusively while living in NYC and Rochester, but it is not feasible here outside of Utica & Rome.

Freedom to go where I want, when I want.

By drving, I control my own situation.

bringing children to school and then to work would be too difficult and time consuming .

Come and go as I please

I have to get to work, but then I have to go to several other sites during my work day, and I rely on my car to do that.

Work / Job requires self transportation.

Freedom of choice; freedom of ownership

I work in Camden but live in XXXXXXXXXXXXXXXX

Dealing with the people on the bus

have to attend meetings & other functions outside of downtown utica (sometimes with little notice)

bringing child to school/daycare

appendix b

system performance report



GOVERNMENTAL POLICY AND LIAISON COMMITTEE

Boehlert Center at Union Station 321 Main St., Utica NY 13501 Phone: 315.798.5710 E-mail: transplan@ocgov.net www.hocts.org

Chairperson, BERNARO PEPLINSKI, SR., Chairman, Herkimer County Legislature Secretary, REGINA VENETTOZZI, Interim Commissioner, Oneida County Dept. of Planning Vice-chairperson, ANTHONY J. PICENTE, JR. Oneida County Executive Director, DANA R. CRISINO, AICP, Herkimer-Oneida County Transportation Study

HOCTS Resolution 2019 - 28

Long-Range Transportation Plan 2020-2040 System Performance Report

- WHEREAS, the Herkimer Oneida Counties Transportation Study (HOCTS) is designated by the Governor of New York State as the Metropolitan Planning Organization (MPO) of the Utica-Rome Metropolitan Planning Area; and
- WHEREAS, pursuant to the Moving Ahead for Progress in the 21st Century Act (MAP-21) and carried through into the Fixing America's Surface Transportation (FAST) Act, Metropolitan Planning Organizations (MPOs) must employ a transportation performance management approach in carrying out their federally-required planning and programming activities; and
- WHEREAS, Federal regulations require that the urban transportation planning process include the cooperative development of a long-range transportation plan covering no less than a 20-year forecast period; and
- WHEREAS, transportation performance management shall be utilized to advance the general policy and purposes of the public transportation program as included in 49 USC §5301(a) and (b); and
- WHEREAS, Metropolitan transportation plans adopted or amended after the following dates must include performance targets for the measures associated with the following performance management rulemakings: May 27, 2018 Highway Safety Improvement Program (HSIP) and Highway Safety, October 1, 2018 Transit Asset Management, May 20, 2019 Pavement and Bridge Condition, May 20, 2019 System Performance/ Freight/ Congestion Mitigation & Air Quality Improvement (CMAQ) Program, July 20, 2021 for Transit Safety; and

- WHEREAS, HOCTS 2020-2040 LRTP addresses system performance and freight reliability, identifies infrastructure needs within the Mohawk Valley region, and provides funding for targeted improvements; and
- WHEREAS, the attached, "Herkimer-Oneida Counties Transportation Study Long Range Transportation Plan 2020-2040 System Performance Report" provides a narrative of how the LRTP addresses performance measures; and
- NOW, THEREFORE BE IT RESOLVED, that HOCTS hereby accepts the "Herkimer-Oneida Counties Transportation Study Long Range Transportation Plan 2020-2040 System Performance Report" for the HOCTS 2020-2040 LRTP; and
- **BE IT FINALLY RESOLVED**, that the GP&L Committee hereby directs the Chairman to communicate this action to the appropriate State and Federal officials in the prescribed manner.

Garal Peplinski, Sr. Date

Chairperson

Regina Venettozzi Interim Secretary



GOVERNMENTAL POLICY AND LIAISON COMMITTEE

Boehlert Center at Union Station 321 Main St., Utica NY 13501 Phone: 315.798.5710 E-mail: transplan@ocgov.net www.hocts.org

Chairperson, BERNARD PEPLINSKI, SR., Chairman, Herkimer County Legislature Secretary, REGINA VENETTOZZI, Interim Commissioner, Oneida County Dept. of Planning Vice-chairperson, ANTHONY J. PICENTE, JR. Oneida County Executive Director, DANA R. CRISINO, AICP, Herkimer-Oneida County Transportation Study

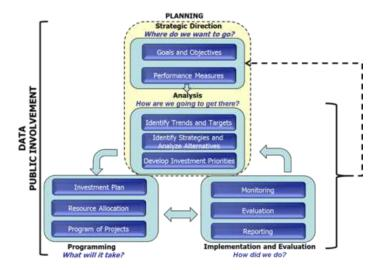
Herkimer-Oneida Counties Transportation Study Long Range Transportation Plan 2020-2040 System Performance Report

Background

Pursuant to the Moving Ahead for Progress in the 21st Century Act (MAP-21) and carried through into the Fixing America's Surface Transportation (FAST) Act, Metropolitan Planning Organizations (MPOs) must employ a transportation performance management approach in carrying out their federally-required planning and programming activities. Chapter 23 part 150(b) of the *United States Code* [23USC §150(b)] includes the following seven national performance goals for the Federal-Aid Highway Program:

- <u>Safety</u> To achieve a significant reduction in traffic fatalities and serious injuries on all public roads.
- <u>Capital Assets Condition</u> To maintain the highway infrastructure and transit capital asset systems in a state of good repair.
- <u>Congestion Reduction</u> To achieve a significant reduction in congestion on the National Highway System (NHS).
- System Reliability To improve the efficiency of the surface transportation system.
- <u>Freight Movement and Economic Vitality</u> To improve the national freight network, strengthen the ability of rural communities to access national and international trade markets, and support regional economic development.
- <u>Environmental Sustainability</u> To enhance the performance of the transportation system while protecting and enhancing the natural environment.
- <u>Reduced Project Delivery Delays</u> To reduce project costs, promote jobs and the
 economy, and expedite the movement of people and goods by accelerating project
 completion through eliminating delays in the project development and delivery process,
 including reducing regulatory burdens and improving agencies' work practice.

On the public transportation side, transportation performance management shall be utilized to advance the general policy and purposes of the public transportation program as included in 49USC §5301(a) and (b).



HOCTS 2020 – 2040 LRTP was adopted on December 17, 2019 vis HOCTS Resolution 2019-27 Metropolitan transportation plans (MTPs) adopted or amended after the following dates must include performance targets for the measures associated with the following performance management rulemakings:

- May 27, 2018 Highway Safety Improvement Program (HSIP) and Highway Safety
- October 1, 2018 Transit Asset Management
- May 20, 2019 Pavement and Bridge Condition
- May 20, 2019 System Performance/Freight/Congestion Mitigation & Air Quality Improvement (CMAQ) Program
- July 20, 2021 for Transit Safety

HSIP and Highway Safety

Performance Targets

On March 15, 2016, the Federal Highway Administration (FHWA) published the final rule for the HSIP and Safety Performance Management (Safety PM) Measures in the *Federal Register* with an effective date of April 14, 2016.

The 2017 New York Strategic Highway Safety Plan (SHSP) is intended to reduce "the number of fatalities and serious injuries resulting from motor vehicle crashes on public roads in New York State." The SHSP guides the New York State Department of Transportation (NYSDOT), the MPOs, and other safety partners in addressing safety and defines a framework for implementation activities to be carried out across New York State. The NYSDOT Highway Safety Improvement Program (HSIP) annual report documents the statewide performance targets.

HOCTS agreed to support the NYSDOT statewide 2020 targets for the following Safety PM measures based on five year rolling averages per Title 23 Part 490,207 of the Code of Federal Regulations October 4, 2019 via Resolution 2019 – 21:

- Number of Fatalities: 1,040.4
- Rate of Fatalities per 100M Vehicle Miles Traveled (VMT): 0.826
- Number of Serious Injuries 11,017.0
- Rate of Serious Injuries per 100M VMT: 8.709
- Number of Non-motorized Fatalities and Serious Injuries: 2,626.8

Description of Progress

Safety is a critical component of HOCTS's mission, and the projects on the LRTP are consistent with the need to address safety. Safety is a primary consideration in the selection of projects to be included in the LRTP. The measures align with the HOCTS 2020 LRTP, which is "to develop an integrated, intermodal transportation system which efficiently, conveniently, and reliably provides a mobility network that is responsive to the community's need for safe and secure movement of people and goods." The projects on the LRTP are consistent with the need to address safety. Safety is a consideration in the selection of projects to be included in the LRTP.

As noted above, HOCTS works with NYSDOT Region 2 to cooperatively develop and manage the TIP. Prior to each TIP/STIP cycle, HOCTS is provided Planning Targets for each Federal formula fund source and meets with the RPPM to review potential projects. The extent to which the project improves the safety of the existing transportation system is taken into consideration, coupled with overall system need in that particular area. Additionally, projects that are primarily intended to address a safety deficiency are expected to determine the benefit/cost ratio using the detailed analysis described in the NYSDOT Safety Investigations Procedures Manual or a comparable quantitative methodology to be considered for HSIP funds. The TIP also includes projects that are not primarily intended to address safety deficiencies but do address such deficiencies as part of the larger project. The TIP includes projects programmed with HSIP funds and other fund sources that are expected to materially benefit the safety of the traveling public on roadways throughout the metropolitan planning area. The HOCTS TIP has been reviewed and the anticipated effect of the overall program is that it will contribute to progress made in addressing the safety performance targets established by the State.

Transit Asset Management

The Federal Transit Administration (FTA) published a final Transit Asset Management (TAM) rule on July 26, 2016. The rule applies to all recipients and subrecipients of Federal transit funding that own, operate, or manage public transportation capital assets. The rule defines the term "state of good repair," requires that public transportation providers develop and implement TAM plans, and establishes State of Good Repair (SGR) standards and performance measures for four transit asset categories: rolling stock, transit equipment, transit infrastructure, and facilities. Table 1 below identifies the federal transit asset performance measures.

Table 1. FTA TAM Performance Measures

Asset Category	Performance Measure and Asset Class
Rolling Stock	Percentage of revenue vehicles within a particular asset class that have either met or exceeded their useful life benchmark
Equipment	Percentage of non-revenue, support-service and maintenance vehicles that have met or exceeded their useful life benchmark
Infrastructure	Percentage of track segments with performance restrictions
Facilities	Percentage of facilities within an asset class rated below condition 3.0 on the Transit Economic Requirements Model (TERM) scale

Baseline Conditions

Table 2 presents the baseline performance/conditions for transit assets in HOCTS planning area. Additional information on TAM condition, targets and strategies to address performance is under development as part of TAM plans transit providers are required to develop, with final plans due to FTA in October 2018.

Table 2. Baseline Transit Asset Performance/Condition

Asset Category - Performance Measure	Asset Class	Useful Life Benchmark	Baseline Condition
Rolling Stock			
	Bus	14	%
Age - % of revenue vehicles within a	Cutaway Bus	10	%
particular asset class that have met or exceeded their Useful Life	Mini-Bus	10	%
Benchmark (ULB)	Van	8	%
	Auto	8	%
Equipment			
	Non-Revenue/Service Automobile	n/a	%
Age - % of non-revenue vehicles within a particular asset class that	Trucks and other Rubber Tire Vehicles	8	%
have met or exceeded their ULB	Maintenance Equipment	n/a	%
	Auto	8	%
Infrastructure			
% of track segments with performance restrictions (as applicable)	Rail fixed guideway track	n/a	%

Asset Category - Performance Measure	Asset Class	Useful Life Benchmark	Baseline Condition
Facilities			
Condition - % of facilities with a condition rating below 3.0 on the FTA TERM Scale	Administration	n/a	%
	Maintenance	n/a	%
	Parking Structures	n/a	%
	Passenger Facilities	n/a	%
	Shelter	n/a	%

Performance Targets

Public transportation providers set transit asset targets annually and must provide the targets to each MPO in which the transit provider's projects and services are programmed in the MPO's Transportation Improvement Program (TIP). MPOs must then set targets after transit agencies set initial targets, and again when updating subsequent LRTPs. MPOs can either agree to program projects that will support the transit provider's targets or set their own separate regional targets for the MPO's planning area.

The Central New York Regional Transportation Authority - Centro of Oneida as a Tier I operator set the transit asset targets listed in Table 3. HOCTS agreed to support these transit asset targets on June 6, 2018 via HOCTS Resolution 2018-08.

Table 3. Transit Asset Targets

Asset Category - Performance Measure	Asset Class	Useful Life Benchmark	2018 Target		
Rolling Stock					
Age - % of revenue vehicles within a particular asset class that have met or exceeded their ULB	Bus	14	%		
	Cutaway Bus	8	%		
	Over-the-road	14	%		
Equipment					
Age - % of non-revenue vehicles within a particular asset class that have met or exceeded their ULB	Non-Revenue/Service Automobile	n/a	%		
	Trucks and other Rubber Tire Vehicles	8	%		
	Maintenance Equipment	n/a	%		
	Auto	8	%		

Asset Category - Performance Measure	Asset Class	Useful Life Benchmark	2018 Target	
Infrastructure				
% of track segments with performance restrictions (as applicable)	Rail fixed guideway track	n/a	%	
Facilities				
Condition - % of facilities with a condition rating below 3.0 on the FTA TERM Scale	Administration	3	%	
	Maintenance	n/a	%	
	Parking Structures	n/a	%	
	Passenger Facilities	3	%	
	Shelter	n/a	%	

The NYSDOT, as the sponsor of the group plan that includes Tier II operators, which include Birnie Bus Tours, Inc. as the rural operator in Oneida County (Oneida County Rural Transit), will set performance targets to meet the federal performance management requirements for transit asset management and transit safety.

Description of Progress

The LRTP directly reflects the goals, objectives, performance measures, and targets as they are described in other public transportation plans and processes, and the current HOCTS 2020-2040 LRTP.

To support progress towards TAM performance targets, transit investment and maintenance funding projections in the 2020-2040 LRTP include the New York State programs of Modernization and Enhancements Program and State Transit Operating Assistance. Addressing the SGR of capital assets is an overarching goal of this process.

Pavement and Bridge Condition Measures (PM2)

FHWA published the Pavement and Bridge Condition Performance Measures Final Rule in January 2017. This rule, which is also referred to as the PM2 rule, establishes six performance measures for pavement and bridge condition on Interstate and non-Interstate National Highway System (NHS) roads. The PM2 measures are:

- Percent of Interstate pavements in good condition;
- Percent of Interstate pavements in poor condition;
- Percent of non-Interstate NHS pavements in good condition;
- Percent of non-Interstate NHS pavements in poor condition;

- Percent of NHS bridges (by deck area) classified as in good condition; and
- Percent of NHS bridges (by deck area) classified as in poor condition.

Pavement Condition Measures

The four pavement condition measures represent the percentage of lane-miles on the Interstate and non-Interstate NHS that are in good condition or poor condition. The PM2 rule defines NHS pavement types as either asphalt, jointed concrete, or continuously reinforced concrete pavement (CRCP), and defines five pavement condition metrics that states are to use to assess pavement condition:

- International Roughness Index (IRI) an indicator of roughness; applicable to all three pavement types.
- Cracking percent percentage of the payement surface exhibiting cracking; applicable to all three pavement types.
- Rutting extent of surface depressions; applicable to asphalt pavements only.
- Faulting vertical misalignment of pavement joints; applicable to jointed concrete pavements only.
- Present Serviceability Rating (PSR) a quality rating that is applicable only to NHS roads with posted speed limits of less than 40 miles per hour, for example toll plazas and border crossings. A state may choose to collect and report PSR for applicable segments as an alternative to the other four metrics.

For each payement metric, a threshold is used to establish good, fair, or poor condition. Table 4 lists the thresholds. Using these metrics and thresholds, payement condition is assessed for each 0.1 mile section of the through travel lanes of mainline highways on the Interstate or the non-Interstate NHS, as follows:

- Asphalt segments are assessed using the IRI, cracking, and rutting metrics, while jointed concrete segments are assessed using IRI, cracking, and faulting. For these two pavement types, each segment is rated good if the rating for all three metrics are good, and poor if the ratings for two or more metrics are poor.
- Continuous concrete segments are assessed using the IRI and cracking metrics. A segment is rated good if both metrics are rated good, and poor if both metrics are rated poor.
- If a state collects and reports PSR for any applicable payement segments, those seaments are rated according to the PSR scale in Table 4.

For all three pavement types, sections that are not good or poor are rated fair.

Table 4. Pavement Condition Metric Performance Thresholds

Metric Rating	Good	Fair	Poor
IRI (inches/mile) (Applies to all pavements)	< 95	95 – 170	> 170
Cracking Percent (%) (Applies to all pavements)	< 5	CRCP: 5 – 10 Jointed: 5 – 15 Asphalt: 5 – 20	CRCP: > 10 Jointed: > 15 Asphalt: > 20
Rutting (inches) (for asphalt only)	< 0.20	0.20 - 0.40	> 0.40
Faulting (inches) (for jointed concrete only)	< 0.10	0.10 - 0.15	> 0.15

The good/poor pavement condition measures are expressed as a percentage and are determined by summing the total lane-miles of good or poor highway segments and dividing by the total lane-miles of all highway segments on the applicable system. Pavement in good condition suggests that no major investment is needed. Pavement in poor condition suggests major reconstruction investment is needed in the near term.

Bridge Condition Measures

The two bridge condition performance measures refer to the percentage of bridges by deck area on the NHS that are in good or poor condition. Bridge owners are required to inspect bridges on a regular basis and report condition data to FHWA. The measures assess the condition of four bridge components: deck, superstructure, substructure, and culverts.

Each bridge component has a metric rating threshold to establish good, fair, or poor condition, as shown in Table 5. Each bridge on the NHS is evaluated using these ratings. If the lowest rating of the four metrics is greater than or equal to seven, the structure is classified as good. If the lowest rating is less than or equal to four, the structure is classified as poor. If the lowest rating is five or six, it is classified as fair.

Table 5. Bridge Condition Performance Rating Thresholds

Metric Rating	Good	Fair	Poor
Deck	≥ 7	5 or 6	≤ 4
Superstructure	≥ 7	5 or 6	≤ 4
Substructure	≥ 7	5 or 6	≤ 4
Culvert	≥ 7	5 or 6	≤ 4

The bridge condition measures are expressed as the percent of NHS bridges in good or poor condition. The percent is determined by summing the total deck area of good or poor NHS bridges and dividing by the total deck area of the bridges carrying the NHS. Deck area is computed using structure length and either deck width or approach roadway width.

Bridges in good condition suggests that no major investment is needed. Bridges in poor condition are safe to drive on; however, they are nearing a point where substantial reconstruction or replacement is needed.

Pavement and Bridge Condition Performance Target Requirements

Performance for the PM2 measures is assessed over a series of four-year performance periods. The first performance period began on January 1, 2018 and runs through December 31, 2021. NYSDOT must report baseline performance and targets at the beginning of each period and update performance at the midpoint and end of each performance period.

The PM2 rule requires state DOTs and MPOs to establish performance targets for all six measures and monitor progress towards achieving the targets. States must establish:

- Four-year statewide targets for the percent of Interstate pavements in good and poor condition;
- Two-year and four-year statewide targets for the percent of non-Interstate NHS pavements in good and poor condition; and
- Two-year and four-year targets for the percent of NHS bridges (by deck area) in good and poor condition.

MPOs must establish four-year targets for all six measures by either agreeing to program projects that will support the statewide targets or setting quantifiable targets for the MPO's planning area.

The two-year and four-year targets represent expected pavement and bridge condition at the end of calendar years 2019 and 2021, respectively.

NYSDOT Pavement and Bridge Condition Baseline Performance and Established Targets

This system performance report discusses performance for each applicable target as well as the progress achieved by the MPO in meeting targets in comparison with system performance recorded in previous reports. The federal performance measures are new and therefore, performance of the system for each measure and associated targets have only recently been assessed and developed. Accordingly, this first LRTP system performance report highlights performance for the baseline period of 2017. NYSDOT will continue to monitor pavement and bridge condition performance and report to FHWA on a biennial basis. Future system performance reports will discuss progress towards meeting the targets since this initial baseline report.

NYSDOT established statewide PM2 targets on May 20, 2018. HOCTS was then required to establish PM2 targets no later than November 16, 2018. HOCTS agreed to support NYSDOT's PM2 performance targets on September 13, 2018 via HOCTS Resolution 2018 - 19. By adopting NYSDOT's targets, HOCTS agrees to plan and program projects that help NYSDOT achieve these targets.

Table 6 presents baseline performance for each PM2 measure for New York and for HOCTS planning area as well as the two-year and four-year statewide targets established by NYSDOT.

Maintaining (and, where possible, improving) the condition of NHS pavements and bridges is a critical component of HOCTS mission, and the projects on the LRTP are consistent with the need to address the condition of these infrastructure assets. NHS highway and bridge conditions are primary considerations in the selection of projects to be included in the LRTP. HOCTS considers the NHS pavement and bridge conditions in the LRTP/TIP project selection process utilizing data-driven performance based elements. The LRTP and TIP includes projects programmed with NHPP funds and other fund sources.

Table 6. Pavement and Bridge Condition (PM2) Performance and Targets

Performance Measures	5-year Statewide Average 2012- 2016 (Baseline)	New York 2-year Target (2019)	New York 4-year Target (2021)
Percent of Interstate pavements in good condition	52.2%	46.4%	47.3%
Percent of Interstate pavements in poor condition	2.7%	3.1%	4.0%
Percent of non-Interstate NHS pavements in good condition	20.4%	14.6%	14.7%
Percent of non-Interstate NHS pavements in poor condition	8.3%	12.0%	14.3%
Percent of NHS bridges (by deck area) in good condition	20.2%	23.0%	24.0%
Percent of NHS bridges (by deck area) in poor condition	11.7%	11.6%	11.7%

^{*}For the first performance period only (January 1, 2018 through December 31, 2021), baseline condition and 2-year targets are not required for the Interstate pavement condition measures.

HOCTS 2020 LRTP addresses preservation of the transportation system and identifies infrastructure needs within the Mohawk Valley region, and provides funding for targeted pavement and bridge condition improvements.

On or before October 1, 2020, NYSDOT will provide FHWA and HOCTS a detailed report of pavement and bridge condition performance covering the period of January 1, 2018 to December 31, 2019. NYSDOT and HOCTS will also have the opportunity at that time to revisit the four-year PM2 targets.

<u>System Performance, Freight, and Congestion, Mitigation & Air Quality Improvement</u> Program Measures (PM3) On January 18, 2017, FHWA published the system performance, freight, and Congestion, Mitigation and Air Quality Improvement Program (CMAO) Performance Measures Final Rule in the Federal Register. This third FHWA performance measure rule (PM3), which has an effective date of May 20, 2017, established six performance measures to assess the performance of the NHS, freight movement on the Interstate System, and traffic congestion and on-road mobile source emissions for the CMAO Program. The performance measures are:

For the National Highway Performance Program (NHPP)

- 1. Percent of person-miles on the Interstate system that are reliable, also referred to as Level of Travel Time Reliability (LOTTR);
- 2. Percent of person-miles on the non-Interstate NHS that are reliable (LOTTR);

For the National Highway Freight Program (NHFP)

3. Truck Travel Time Reliability Index (TTTR);

For the CMAQ Program

- 4. Annual hours of peak hour excessive delay per capita (PHED);
- 5. Percent of non-single occupant vehicle travel (Non-SOV); and
- 6. Cumulative two-year and four-year reduction of on-road mobile source emissions for CMAQ funded projects (CMAQ Emission Reduction).

The three CMAQ performance measures listed above are applicable only to designated nonattainment areas or maintenance areas for National Ambient Air Quality Standards by the Environmental Protection Agency. HOCTS meets all current air quality standards and is not subject to establishing targets for these performance measures. The remaining performance measures are described below.

LOTTR Measures

Travel time reliability refers to the consistency or dependability of travel times on a roadway from day to day or across different times of the day. For example, if driving a certain route always takes about the same amount of time, that segment is reliable. It may be congested most of the time, not congested most of the time, or somewhere in between, but the conditions do not differ very much from time period to time period. On the other hand, if driving that route takes 20 minutes on some occasions but 45 minutes on other occasions, the route is not reliable.

The LOTTR is defined as the ratio of the longer travel times (80th percentile) to a normal travel time (50th percentile) over applicable roads during four time periods that cover the hours of 6 a.m. to 8 p.m. each day (AM peak, Mid-day, PM peak, and weekends). The LOTTR ratio is calculated for each roadway segment. The segment is reliable if its LOTTR is less than 1.5 during all four time periods. If one or more time periods has a LOTTR of 1.5 or above, that segment is unreliable.

The two LOTTR measures are expressed as the percent of person-miles traveled on the Interstate or non-Interstate NHS system that are reliable. By using person-miles, the measures take into account the total number of people traveling in buses, cars, and trucks over these roadway segments. To obtain total person-miles traveled, the length of each segment is multiplied by an average vehicle occupancy for each type of vehicle on the roadway.

The sum of person-miles on reliable segments is divided by the sum of person-miles on all segments to determine the percent of person-miles traveled that are reliable.

TTTR Measure

The TTTR measure assesses travel time reliability for trucks traveling on the Interstate. A TTTR ratio is generated by dividing the 95th percentile truck travel time by a normal travel time (50th percentile) for each segment of the Interstate system over five time periods throughout weekdays and weekends (AM peak, Mid-day, PM peak, weekend, and overnight). The time periods cover all hours of the day.

For each Interstate segment, the highest TTTR value among the five time periods is multiplied by the length of the segment. The sum of these length-weighted segments is then divided by the total length of Interstate to generate the TTTR Index.

Travel Time Data

The travel time data used to calculate the LOTTR and TTTR measures is provided by FHWA via the National Performance Management Research Data Set (NPMRDS). This dataset contains historical travel times, segment lengths, and Annual Average Daily Traffic (AADT) for Interstate and non-Interstate NHS roads.

PM3 Performance Target Requirements

Performance for the PM3 measures is assessed over a series of four-year performance periods. States must report baseline performance and targets during the first part of the performance period and update performance at the midpoint and end of each performance period.

All MPOs except NYMTC and OCTC should use this paragraph:

For the LOTTR and TTTR measures, the first performance period began on January 1, 2018 and runs through December 31, 2021.

The PM3 rule requires state DOTs and MPOs to establish performance targets for each measure and monitor progress towards achieving the targets. NYSDOT must establish two-year and four-year state targets for the Interstate LOTTR, TTTR, Non-SOV Travel, and CMAQ Emission Reduction measures. For the non-Interstate NHS LOTTR and PHED measures, NYSDOT must establish four-year targets.

Within 180 days of NYSDOT establishing targets, MPOs must establish four-year performance targets for both LOTTR measures, the TTTR measure, and, if applicable, the CMAQ Emission Reduction measure. MPOs establish targets by either agreeing to program projects that will support the State's targets or setting quantifiable targets for the MPO's planning area.

The two-year and four-year targets represent expected performance at the end of calendar years 2019 and 2021, respectively

NYSDOT PM3 Baseline Performance and Established Targets

This system performance report discusses performance for each applicable target as well as the progress achieved by the MPO in meeting targets in comparison with system performance recorded in previous reports. The federal performance measures are new and therefore, performance of the system for each measure and associated targets have only recently been assessed and developed. Accordingly, this first LRTP system performance report highlights performance for the baseline period prior to 2018. NYSDOT will continue to monitor performance and report to FHWA on a biennial basis. Future system performance reports will discuss progress towards meeting the targets since this initial baseline report.

NYSDOT established PM3 targets on May 20, 2018. In consultation with the New York MPOs, NYSDOT subsequently recalculated and amended the State's LOTTR targets after discovering an error in the formula used to determine the 2018 baseline. HOCTS was required to establish PM3 targets no later than November 16, 2018. HOCTS agreed to support NYSDOT's PM3 performance targets on September 13, 2018 via Resolution 2018 - 19 By adopting NYSDOT's targets, HOCTS agrees to plan and program projects that help NYSDOT achieve the State's targets.

Table 7 presents baseline performance for the LOTTR and TTTR measures for New York and for HOCTS planning area as well as the two-year and four-year targets established by NYSDOT.

Providing for the reliable movement of people and goods is a critical component of HOCTS mission, and the projects on the LRTP are consistent with the need to address the reliability of travel times for vehicles, including trucks. HOCTS considers travel time reliability in the LRTP project selection process utilizing performance based elements such as those related to intelligent transportation systems (ITS) and transportation systems management and operations (TSMO) programs in accordance with statewide targets.

Table 7. System Performance and Freight (PM3) Performance and Targets

Performance Measures	New York Performance (Baseline)	New York 2-year Target (2019)	New York 4-year Target (2021)
Percent of person-miles on the Interstate system that are reliable (Interstate LOTTR)	81.3%	73.1%	73.0%
Percent of person-miles on the non- Interstate NHS that are reliable (Non- Interstate NHS LOTTR)	77.0%	0.87%	63.4%
Truck travel time reliability index (TTTR)	1.38	2.00	2.11

HOCTS 2020 LRTP addresses system performance and freight reliability, identifies infrastructure needs within the Mohawk Valley region, and provides funding for targeted improvements.

On or before October 1, 2020, NYSDOT will provide FHWA and HOCTS a detailed report of performance for the PM3 measures covering the period of January 1, 2018 to December 31, 2019. NYSDOT and HOCTS will also have the opportunity at that time to revisit the four-year PM3 targets.



Roundabouts installed on NYS Route 825 in the Griffiss Business and Technology Park through public and private funding partnerships

